IN THE SUPERIOR COURT OF THE STATE OF ARIZONA IN AND FOR THE COUNTY OF MARICOPA

IN RE THE GENERAL ADJUDICATION OF ALL RIGHTS TO USE WATER IN THE GILA RIVER SYSTEM AND SOURCE

W-1 (Salt) W-2 (Verde)

W-3 (Upper Gila) W-4 (San Pedro) (Consolidated)

Contested Case No. W1-11-232

ORDER SETTING DATE FOR SUGGESTED CORRECTIONS OF PROPOSED WATER RIGHTS

17

18

19

20

21

22

23

24 25

26

27

28

This case involves de minimis claims for water rights analyzed by Watershed File Reports 111-20-032, 111-23-AAA-001, 111-24-CCB-011 and 112-17-063, included in the final hydrographic survey report for the San Pedro Watershed ("San Pedro HSR") filed on November 20, 1991. In 1994, the Special Master issued a Memorandum Decision, Findings of Fact, and

CONTESTED CASE NAME: In re San Pedro Riparian National Conservation Area

DESCRIPTIVE SUMMARY: Abstracts issued for proposed water rights for wildlife uses

analyzed by Watershed File Report Nos. 111-20-032, 111-23-AAA-001, 111-24-CCB-011 and

HSR INVOLVED: San Pedro River Watershed Hydrographic Survey Report.

112-17-063, and a deadline set to file suggested corrections.

NUMBER OF PAGES: 33

DATE OF FILING: November 28, 2022

7/1

Conclusions of Law for Group 1 Cases involving Stockwatering, Stockponds, and Domestic Uses, dated November 14, 1994, amended February 23, 1995, approved and modified September 27, 2002 ("Decision"). The Decision established the procedures for adjudicating *de minimis* water rights for claims in the San Pedro watershed.

After the proposed water right abstracts have been prepared, "the litigants will be provided an opportunity to suggest the correction of mistakes in the proposed abstracts." Decision, p. 47. Once the clerical corrections have been completed, the abstracts will be included in a catalog of proposed water rights where they will be subject to very limited set of objections and, ultimately in a final decree. As required by the Decision, proposed water right abstracts have been prepared for the *de minimis* water rights analyzed by Watershed File Reports 111-20-032, 111-23-AAA-001, 111-24-CCB-011 and 112-17-063, which are attached as Appendix A.

IT IS ORDERED that any suggested corrections to the proposed abstracts shall be filed on or before January 27, 2023. If the United States proposes any corrections to the legal descriptions, the proposed corrections shall be accompanied by a map showing the location of the potential water use and point of diversion.

Susan Ward Harris Special Master h. Harris

The original of the foregoing was delivered to the Clerk of the Maricopa County Superior Court on November 28, 2022 for filing and distributing a copy to all persons listed on the Court approved mailing list for this Contested Case.

Emily Natale

APPENDIX A

111-20-032-SP002

111-20-032-WL001

111-20-032-WL002

111-20-032-WL003

111-20-032-WL004

111-20-032-WL005

111-20-032-WL007

111-20-032-WL008

111-20-032-WL009

111-20-032-WL010

111-23-AAA-001-WL001

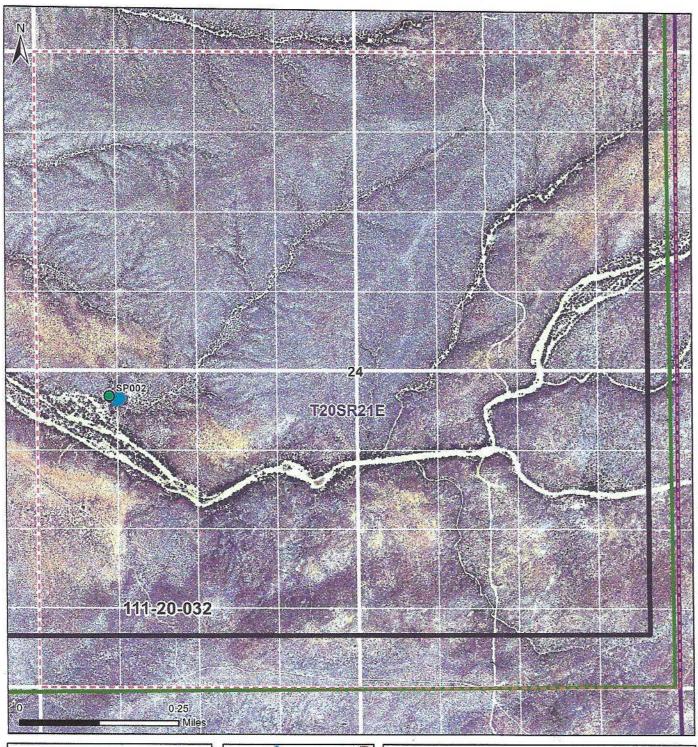
111-24-CCB-011-WL001


112-17-063-SP001

112-17-063-SW001

112-17-063-SW002

Attributes	Proposed Abstract of Water Right
1. Proposed Water Right No.:	111-20-032-SP002
2. Owner of Water Right:	United States on behalf of Bureau of Land Management
3. Landowner:	United States on behalf of Bureau of Land Management
4. Statement of Claimant No.	39-11232
5. Statement of Claimant Name:	United States on behalf of Bureau of Land Management
6. Lessee or Permittee:	N/A
7. Basis of Right:	38-19221
8. Beneficial Use:	Wildlife watering from a stock pond
9. Priority Date:	December 31, 1955
10. Quantity:	Not to exceed (≤) 4 acre-feet annually with continuous fill
11. Place of Use:	NENWSW Sec. 24 T20S R21E of the Gila and Salt River Baseline and Meridian, Cochise County, Arizona (see attached map)
12. Point of Diversion:	NENWSW Sec. 24 T20S R21E of the Gila and Salt River Baseline and Meridian, Cochise County, Arizona (see attached map)
13. Source of Water:	Unnamed tributary in the Sierra Vista subwatershed of the San Pedro watershed
14. Name of Facility:	Unnamed stockpond







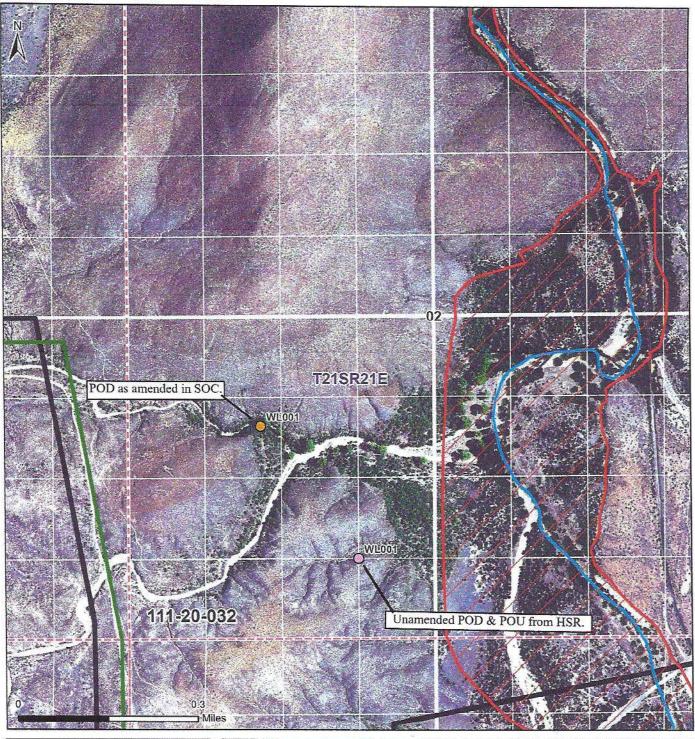
Location for PWR 111-20-032-SP002


Section 24 T20S R21E

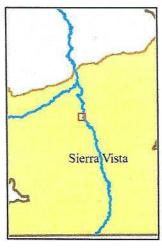
In re San Pedro Riparian National Conservation Area Contested Case W1-11-232 Watershed File Report 111-20-032



1. Proposed Water Right No.:	111-20-032-WL001
2. Owner of Water Right:	United States on behalf of Bureau of Land Management
3. Landowner:	United States on behalf of Bureau of Land Management
4. Statement of Claimant No.:	39-674
5. Statement of Claimant Name:	United States on behalf of Bureau of Land Management
6. Lessee or Permitee:	N/A
7. Basis of Right:	4A-4019
8. Beneficial Use:	Wildlife watering
9. Priority Date:	May 13, 1957
10. Quantity:	Reasonable use
11. Place of Use:	SENWSW Sec. 2 T21S R21E of the Gila and Salt River Baseline and Meridian, Cochise County, Arizona (see attached map)
12. Point of Diversion:	SENWSW Sec. 2 T21S R21E of the Gila and Salt River Baseline and Meridian, Cochise County, Arizona (see attached map)
13. Source of Water:	Graveyard Gulch Spring in the Sierra Vista subwatershed of the San Pedro River watershed








Potential Locations for PWR 111-20-032-WL001 Section 2 T21S R21E


In re San Pedro Riparian National Conservation Area Contested Case W1-11-232 Watershed File Report 111-20-032



Data sources include: Aerial Imagery: NAIP 2019

1. Proposed Water Right No.:	111-20-032-WL002
2. Owner of Water Right:	United States on behalf of Bureau of Land Management
3. Landowner:	United States on behalf of Bureau of Land Management
4. Statement of Claimant No.:	39-675
5. Statement of Claimant Name:	United States on behalf of Bureau of Land Management
6. Lessee or Permitee:	N/A
7. Basis of Right:	4A-4020
8. Beneficial Use:	Wildlife watering
9. Priority Date:	May 13, 1957
10. Quantity:	Reasonable Use
11. Place of Use:	SWSWNW Sec. 13 T21S R21E of the Gila and Salt River Baseline and Meridian, Cochise County, Arizona (see attached map)
12. Point of Diversion:	SWSWNW Sec.13 T21S R21E of the Gila and Salt River Baseline and Meridian, Cochise County, Arizona (see attached map)
13. Source of Water:	Moson Spring in the Sierra Vista subwatershed of the San Pedro River watershed








Location for PWR 111-20-032-WL002 Section 13 T21S R21E


In re San Pedro Riparian National Conservation Area Contested Case W1-11-232 Watershed File Report 111-20-032

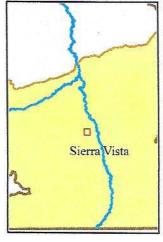


Data sources include: Aerial Imagery: NAIP 2019

1. Proposed Water Right No.:	111-20-032-WL003
2. Owner of Water Right:	United States on behalf of Bureau of Land Management
3. Landowner:	United States on behalf of Bureau of Land Management
4. Statement of Claimant No.:	39-676
5. Statement of Claimant Name:	United States on behalf of Bureau of Land Management
6. Lessee or Permitee:	N/A
7. Basis of Right:	4A-4021
8. Beneficial Use:	Wildlife watering
9. Priority Date:	May 13, 1957
10. Quantity:	Reasonable Use
11. Place of Use:	SENESE Sec. 26 T21S R21E of the Gila and Salt River Baseline and Meridian, Cochise County, Arizona (see attached map)
12. Point of Diversion:	SENESE Sec. 26 T21S R21E of the Gila and Salt River Baseline and Meridian, Cochise County, Arizona (see attached map)
13. Source of Water:	Murray Spring in the Sierra Vista subwatershed of the San Pedro River watershed







Location for PWR 111-20-032-WL003


Section 26 T21S R21E


In re San Pedro Riparian National Conservation Area Contested Case W1-11-232 Watershed File Report 111-20-032

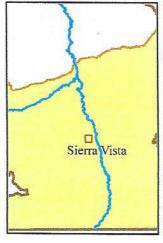


Data sources include: Aerial Imagery: NAIP 2019

1. Proposed Water Right No.:	111-20-032-WL004
2. Owner of Water Right:	United States on behalf of Bureau of Land Management
3. Landowner:	United States on behalf of Bureau of Land Management
4. Statement of Claimant No.:	39-677
5. Statement of Claimant Name:	United States on behalf of Bureau of Land Management
6. Lessee or Permitee:	N/A
7. Basis of Right:	10-0204165, 4A-4022
8. Beneficial Use:	Wildlife watering
9. Priority Date:	December 31, 1896
10. Quantity:	Reasonable use
11. Place of Use:	SESE Sec. 36 T21S R21E of the Gila and Salt River Baseline and Meridian, Cochise County, Arizona (see attached map)
12. Point of Diversion:	SESE Sec. 36 T21S R21E of the Gila and Salt River Baseline and Meridian, Cochise County, Arizona (see attached map)
13. Source of Water:	Horsethief Spring in the Sierra Vista subwatershed of the San Pedro River watershed







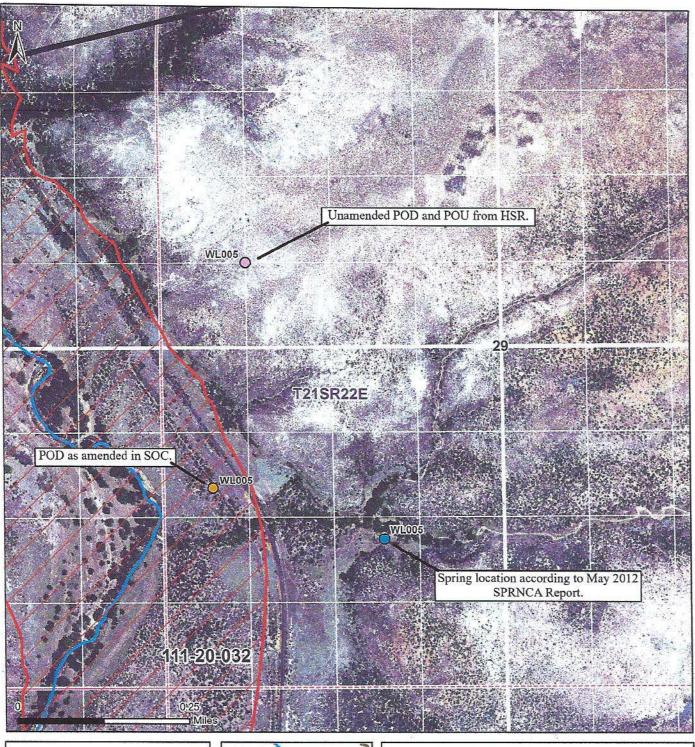
Location for PWR 111-20-032-WL004

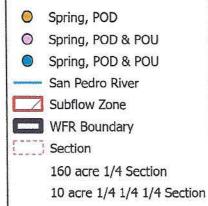
Section 36 T21S R21E

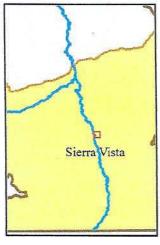
In re San Pedro Riparian National Conservation Area Contested Case W1-11-232 Watershed File Report 111-20-032



1. Proposed Water Right No.:	111-20-032-WL005
2. Owner of Water Right:	United States on behalf of Bureau of Land Management
3. Landowner:	United States on behalf of Bureau of Land Management
4. Statement of Claimant No.:	39-678
5. Statement of Claimant Name:	United States on behalf of Bureau of Land Management
6. Lessee or Permitee:	N/A
7. Basis of Right:	10-0201095, 4A-4023
8. Beneficial Use:	Wildlife watering
9. Priority Date:	December 31, 1879
10. Quantity:	Reasonable use
11. Place of Use:	NWSESW Sec. 29 T21 R22E of the Gila and Salt River Baseline and Meridian, Cochise County, Arizona (see attached map)
12. Point of Diversion:	NWSESW Sec. 29 T21 R22E of the Gila and Salt Rive Baseline and Meridian, Cochise County, Arizona (see attached map)
13. Source of Water:	Lewis Spring South in the Sierra Vista subwatershed of the San Pedro River watershed





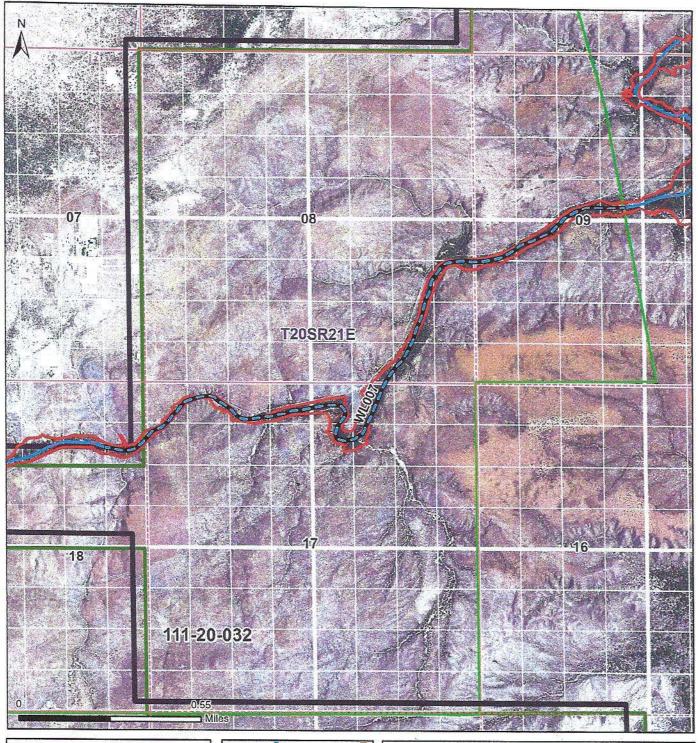


Potential Locations for PWR 111-20-032-WL005 Section 29 T21S R22E

In re San Pedro Riparian National Conservation Area Contested Case W1-11-232 Watershed File Report 111-20-032



1. Proposed Water Right No.:	111-20-032-WL007
2. Owner of Water Right:	United States on behalf of Bureau of Land Management
3. Landowner:	United States on behalf of Bureau of Land Management
4. Statement of Claimant Nos.:	39-7752
5. Statement of Claimant Name:	United States on behalf of Bureau of Land Management
6. Lessee or Permitee:	N/A
7. Basis of Right:	36-4730
8. Beneficial Use:	Stock and wildlife watering
9. Priority Date:	December 31, 1884
10. Quantity:	Reasonable use
11. Place of Use:	NWNWNW Sec. 17 T20S R21E of the Gila and Salt River Baseline and Meridian, Cochise County, Arizona (see attached map)
12. Point of Diversion:	NWNWNW Sec. 17 T20S R21E of the Gila and Salt River Baseline and Meridian, Cochise County, Arizona (see attached map)
13. Source of Water:	Babocomari River








Location for PWR 111-20-032-WL007


Section 8, 9, 17, & 18 T20S R21E

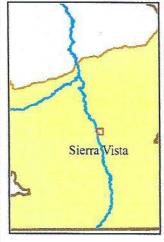
In re San Pedro Riparian National Conservation Area Contested Case W1-11-232 Watershed File Report 111-20-032



1. Proposed Water Right No.:	111-20-032-WL008
2. Owner of Water Right:	United States on behalf of Bureau of Land Management
3. Landowner:	United States on behalf of Bureau of Land Management
4. Statement of Claimant Nos.:	39-13993, 39-14503
5. Statement of Claimant Name:	United States on behalf of Bureau of Land Management
6. Lessee or Permitee:	N/A
7. Basis of Right:	33-95388
8. Beneficial Use:	Wildlife watering
9. Priority Date:	December 31, 1990
10. Quantity:	Reasonable use
11. Place of Use:	NWNWNW Sec. 29 T21S R22E of the Gila and Salt River Baseline and Meridian, Cochise County, Arizona (see attached map)
12. Point of Diversion:	NWNWNW Sec. 29 T21S R22E of the Gila and Salt River Baseline and Meridian, Cochise County, Arizona (see attached map)
13. Source of Water:	Lewis Spring North in the Sierra Vista subwatershed of the San Pedro River watershed







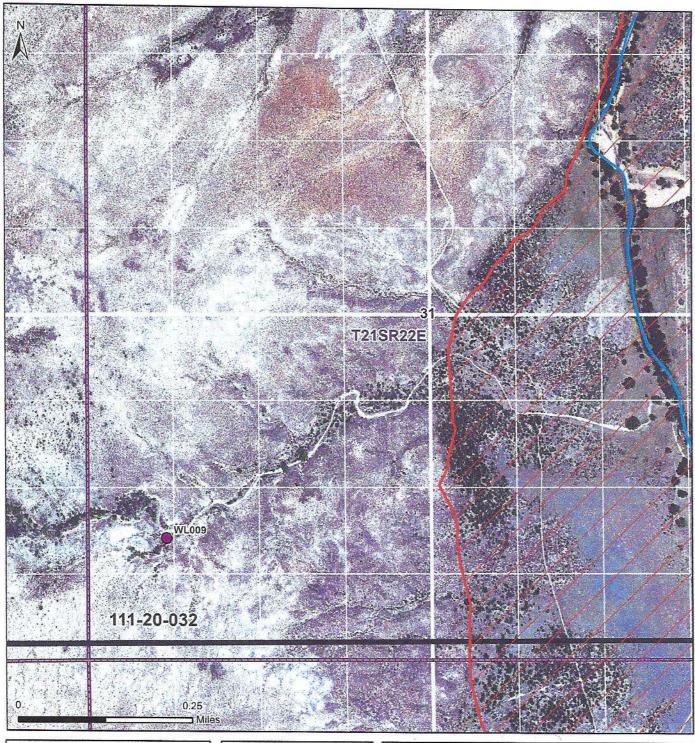
Location for PWR 111-20-032-WL008


Section 29 T21S R22E

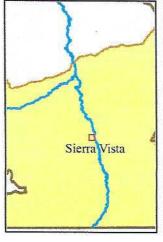
In re San Pedro Riparian National Conservation Area Contested Case W1-11-232 Watershed File Report 111-20-032



1. Proposed Water Right No.:	111-20-032-WL009
2. Owner of Water Right:	United States on behalf of Bureau of Land Management
3. Landowner:	United States on behalf of Bureau of Land Management
4. Statement of Claimant Nos.:	39-13992, 39-14505
5. Statement of Claimant Name:	United States on behalf of Bureau of Land Management
6. Lessee or Permitee:	N/A
7. Basis of Right:	33-95392
8. Beneficial Use:	Wildlife watering
9. Priority Date:	December 31, 1990
10. Quantity:	Reasonable use
11. Place of Use:	NWSWSW Sec. T31 21S R22E of the Gila and Salt River Baseline and Meridian, Cochise County, Arizona (see attached map)
12. Point of Diversion:	NWSWSW Sec. T31 T21S R22E of the Gila and Salt River Baseline and Meridian, Cochise County, Arizona (see attached map)
13. Source of Water:	Meusel Spring in the Sierra Vista subwatershed of the San Pedro River watershed








Location for PWR 111-20-032-WL009


Section 31 T21S R22E

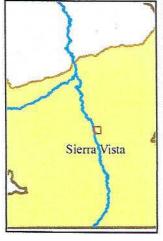
In re San Pedro Riparian National Conservation Area Contested Case W1-11-232 Watershed File Report 111-20-032



1. Proposed Water Right No.:	111-20-032-WL010
2. Owner of Water Right:	United States on behalf of Bureau of Land Management
3. Landowner:	United States on behalf of Bureau of Land Management
4. Statement of Claimant Nos.:	39-13997, 39-14504
5. Statement of Claimant Name:	United States on behalf of Bureau of Land Management
6. Lessee or Permitee:	N/A
7. Basis of Right:	33-95383
8. Beneficial Use:	Wildlife watering
9. Priority Date:	December 31, 1990
10. Quantity:	Reasonable use
11. Place of Use:	NWNWNW Sec. 29 T21S R22E of the Gila and Salt River Baseline and Meridian, Cochise County, Arizona (see attached map)
12. Point of Diversion:	NWNWNW Sec. 29 T21S R22E of the Gila and Salt River Baseline and Meridian, Cochise County, Arizona (see attached map)
13. Source of Water:	Lomeli Spring in the Sierra Vista subwatershed of the San Pedro River watershed







Location for PWR 111-20-032-WL010

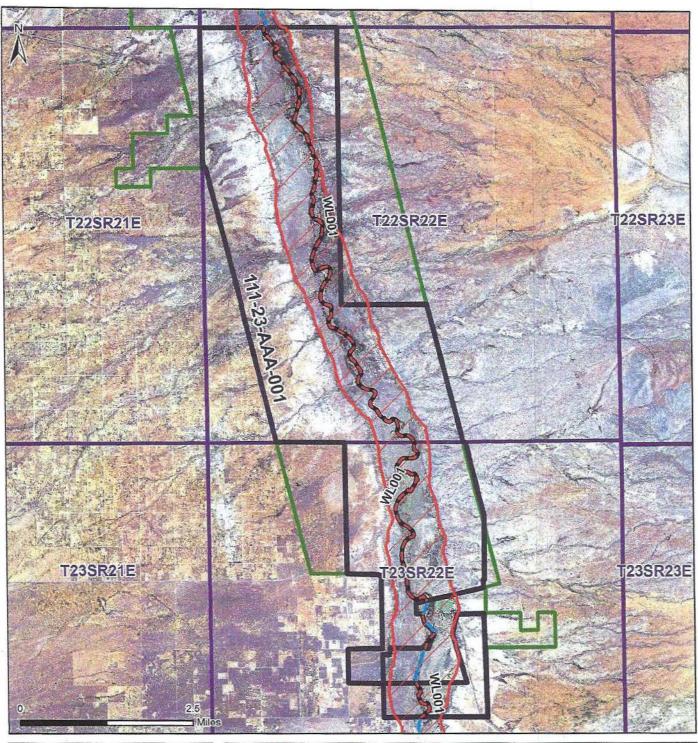
Section 29 T21S R22E

In re San Pedro Riparian National Conservation Area Contested Case W1-11-232 Watershed File Report 111-20-032

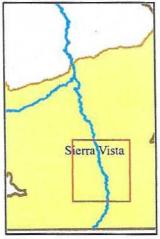


Data sources include: Aerial Imagery: NAIP 2019

1. Proposed Water Right No.:	111-23-AAA-001-WL001
2. Owner of Water Right:	United States on behalf of Bureau of Land Management
3. Landowner:	United States on behalf of Bureau of Land Management
4. Statement of Claimant Nos.:	39-13610, 39-13611, 39-13998, 39-13999, 39-14506, 39-14507
5. Statement of Claimant Name:	United States on behalf of Bureau of Land Management
6. Lessee or Permitee:	N/A
7. Basis of Right:	33-95394, 33-95789, 4A-4069
8. Beneficial Use:	Wildlife watering
9. Priority Date:	June 14,1957
10. Quantity:	Reasonable use
11. Place of Use:	SWSWSW Sec. 22 T23S R22E of the Gila and Salt River Baseline and Meridian, Cochise County, Arizona (see attached map)
12. Point of Diversion:	SWSWSW Sec. 22 T23S R22E of the Gila and Salt River Baseline and Meridian, Cochise County, Arizona (see attached map)
13. Source of Water:	San Pedro River







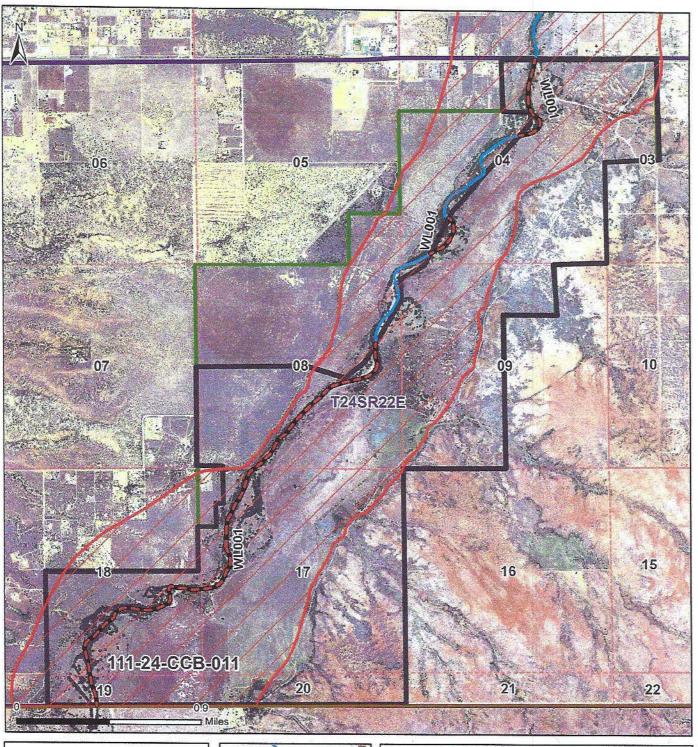
Location for PWR 111-23-AAA-001-WL001 T22S R22E & T23S R22E

In re San Pedro Riparian National Conservation Area Contested Case W1-11-232 Watershed File Report 111-23-AAA-001



Data sources include: Aerial Imagery: NAIP 2019

1. Proposed Water Right No.:	111-24-CCB-011-WL001
2. Owner of Water Right:	United States on behalf of Bureau of Land Management
3. Landowner:	United States on behalf of Bureau of Land Management
4. Statement of Claimant No.:	39-13610, 39-14482, 39-14485
5. Statement of Claimant Name:	United States on behalf of Bureau of Land Management
6. Lessee or Permitee:	N/A
7. Basis of Right:	33-95780
8. Beneficial Use:	Wildlife watering
9. Priority Date:	January 8, 1991
10. Quantity:	Reasonable use
11. Place of Use:	NWNENW Sec. 19 T24S R22E of the Gila and Salt River Baseline and Meridian, Cochise County, Arizona (see attached map)
12. Point of Diversion:	NWNENW Sec. 19 T24S R22E of the Gila and Salt River Baseline and Meridian, Cochise County, Arizona (see attached map)
13. Source of Water:	San Pedro River







Location for PWR 111-24-CCB-011-WL001

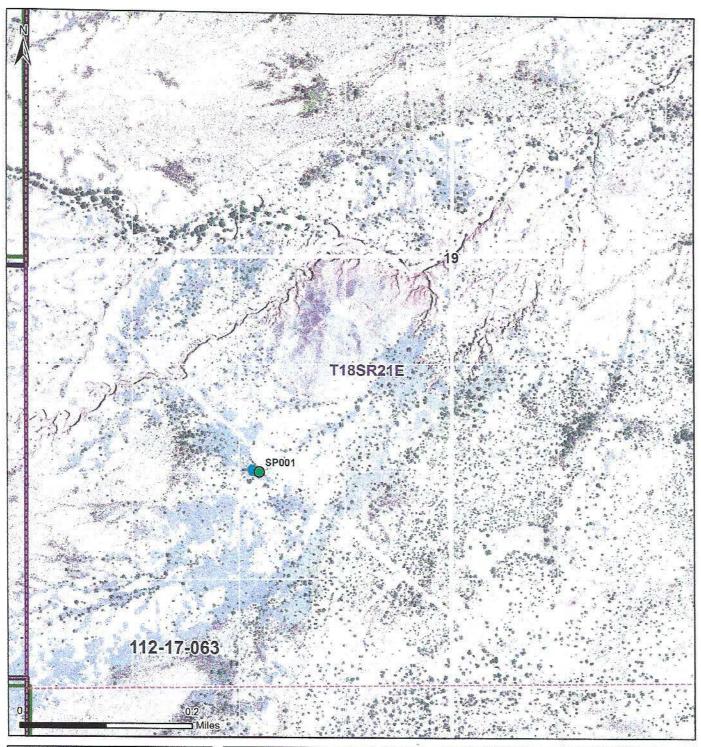
Section 4, 8, 9, 17, 18, & 19 T24S R22E


In re San Pedro Riparian National Conservation Area Contested Case W1-11-232 Watershed File Report 111-24-CCB-011



Abstract of Water Right San Pedro Watershed

1. Proposed Water Right No.:	112-17-063 SP001
2. Owner of Water Right:	United States on behalf of Bureau of Land Management
3. Landowner:	United States on behalf of Bureau of Land Management
4. Statement of Claimant No:	39-13628
5. Statement of Claimant Name:	United States on behalf of Bureau of Land Management
6. Lessee or Permitee:	N/A
7. Basis of Right:	38-94145
8. Beneficial Use:	Wildlife watering from a stockpond
9. Priority Date:	December 31, 1977
10. Quantity:	Not to exceed (<) 4 acre-feet annually with continuous fill
11. Place of Use:	NESW Sec. 19 T18S R21E of the Gila and Salt River Baseline and Meridian, Cochise County, Arizona (see attached map)
12. Point of Diversion:	NESW Sec. 19 T18S R21E of the Gila and Salt River Baseline and Meridian, Cochise County, Arizona (see attached map)
13. Source of Water:	Unnamed tributary in the Benson subwatershed of the San Pedro River watershed
14. Name of Facility:	Pipeline Tank







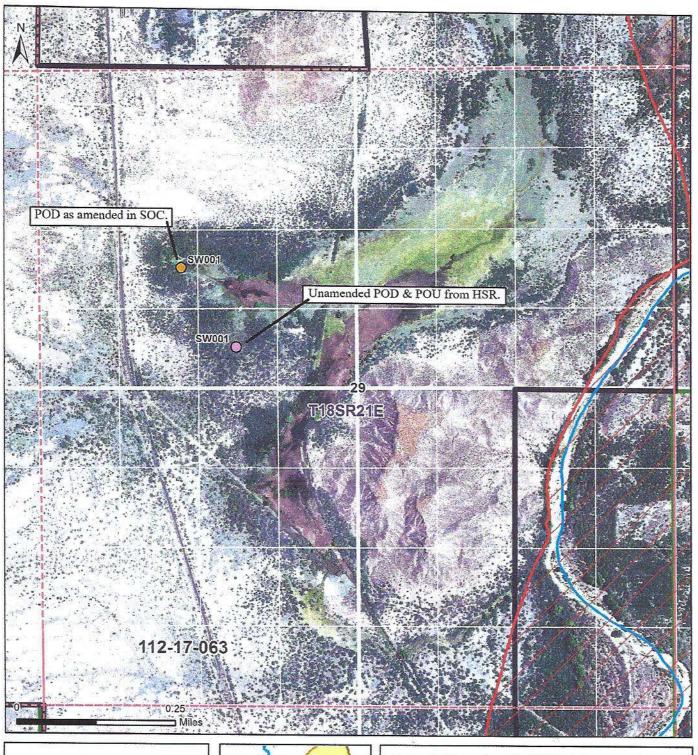
Location for PWR 112-17-063-SP001


Section 19 T18S R21E

In re San Pedro Riparian National Conservation Area Contested Case W1-11-232 Watershed File Report 112-17-063



1. Proposed Water Right No.:	112-17-063-SW001
2. Owner of Water Right:	United States on behalf of Bureau of Land Management
3. Landowner:	United States on behalf of Bureau of Land Management
4. Statement of Claimant No.:	39-670
5. Statement of Claimant Name:	United States on behalf of Bureau of Land Management
6. Lessee or Permitee:	N/A
7. Basis of Right:	10-0216335, 4A-4013
8. Beneficial Use:	Wildlife watering
9. Priority Date:	December 31, 1905
10. Quantity:	Reasonable use
11. Place of Use:	NESWNW Sec. 29 T18S R21E of the Gila and Salt River Baseline and Meridian, Cochise County, Arizona (see attached map)
12. Point of Diversion:	NESWNW Sec. 29 T18S R21E of the Gila and Salt River Baseline and Meridian, Cochise County, Arizona (see attached map)
13. Source of Water:	Little Joe Spring in the Benson subwatershed of the San Pedro River watershed








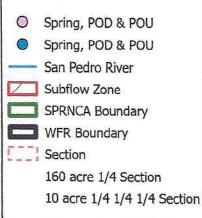
Potential Locations for PWR 112-17-063-SW001 Section 29 T18S R21E

In re San Pedro Riparian National Conservation Area Contested Case W1-11-232 Watershed File Report 112-17-063



1. Proposed Water Right No.:	112-17-063-SW002
2. Owner of Water Right:	United States on behalf of Bureau of Land Management
3. Landowner:	United States on behalf of Bureau of Land Management
4. Statement of Claimant No.:	39-672
5. Statement of Claimant Name:	United States on behalf of Bureau of Land Management
6. Lessee or Permitee:	N/A
7. Basis of Right:	10-0216335, 4A-4012
8. Beneficial Use:	Wildlife watering
9. Priority Date:	December 31, 1905
10. Quantity:	Reasonable use
11. Place of Use:	NENESW Sec. 29 T18S R21E of the Gila and Salt River Baseline and Meridian, Cochise County, Arizona (see attached map)
12. Point of Diversion:	NENESW Sec. 29 T18S R21E of the Gila and Salt River Baseline and Meridian, Cochise County, Arizona (see attached map)
13. Source of Water:	Two Cienega Spring in the Benson subwatershed of the San Pedro River watershed







Potential locations for PWR 112-17-063-SW002

Section 29 T18S R21E

In re San Pedro Riparian National Conservation Area Contested Case W1-11-232 Watershed File Report 112-17-063



Data sources include: Aerial Imagery: NAIP 2019