1		
2		
3		
4		
5		
6	IN THE SUPERIOR COURT	Γ OF THE STATE OF ARIZONA
7	IN AND FOR THE	COUNTY OF APACHE
8		
9	IN RE THE GENERAL ADJUDICATION OF ALL RIGHTS	
10	TO USE WATER IN THE LITTLE	Civil 6417-33-7123
11	COLORADO RIVER SYSTEM AND SOURCE	ORDER TO INITIATE CONTESTED CASE
12		AND ORDER SETTING STATUS
13		CONFERENCE
14		
15	CONTESTED CASE NAME: In re FS-Apac	he Sitgreaves National Forest – AZ Game & Fish
16 17	HSR INVOLVED: Silver Creek Hydrograph	nic Survey
	DESCRIPTIVE SUMMARY: The Clerk of 33-7108. Status conference set for March 2,	f Apache County is directed to initiate Civil 6417- 2023 at 2:15 p.m.
19 20	NUMBER OF PAGES: 13	
20 21	DATE OF FILING: November 4, 2022	
21 22	General Explanation	
23	This Order begins the process nec	essary to adjudicate claims made for rights to
24	appropriable water diverted from land that th	e Apache County Assessor has identified as owned
25	by the United States and managed by the U	Inited States Forest Service. The purpose of the
26		
27		
28		
	1	

General Adjudication is to determine the rights of those persons who filed Statements of Claimant for rights to use appropriable water in Arizona.

3 4 5

6

7

8

9

10

11

1

2

In this case, the Arizona Game and Fish Department ("Claimant") filed Statement of Claimant ("SOC") 39-88150 on September 30, 1985, for rights to use water on land owned by the State of Arizona in the northeast quarter of the northwest quarter of Section 4 T8N R23E. The SOC listed N2NE Section 4 T8N R23E as the point of diversion and Pinetop Springs, tributary to Billy Creek, as the source of the water. The Arizona Game and Fish Department claimed 1,809.95 acre-feet of water per year, with a maximum flow rate of 2.5 cubic feet per second ("cfs").

The Arizona Department of Water Resources ("ADWR") investigated the claims made by the Arizona Game and Fish Department and prepared a report known as Watershed File Report No. 33-56-DAB-17 ("WFR") published in the Final Silver Creek Watershed Hydrographic Survey Report (1991) ("Silver Creek HSR"). A copy of the WFR is attached as Attachment A. The parcel of land investigated is labeled "(17)" and appears on the map for the WFR, attached as Attachment B. Arizona Department of Water Resources found that water was diverted from Billy Creek Diversion and the Pinetop Springs Diversion for a hatchery operated by the Arizona Game and Fish Department. No record exists of objections to the WFR.

The WFR lists the Forest Service as the owner of the land investigated. The records of the Navajo County Assessor indicate that the United States Forest Service owns tax parcel no. 411-56-015. A copy of the map prepared by the Navajo County Assessor showing tax parcel no. 411-56-015 is attached as Attachment C. A survey of the Apache Sitgreaves National Forest, attached as Attachment D, shows the borders of the relevant federal lands as they existed in 1982.

IT IS ORDERED:

2

3

4

5

6

7

8

9

10

11

12

13

14

18

19

20

21

22

23

24

25

26

 1.
 Contested Case. This contested case shall be known as In re FS-Apache

 Sitgreaves National Forest – AZ Game & Fish, and it will adjudicate those appropriable water

 rights asserted in the Statement of Claimant.

2. <u>Litigants</u>. The litigants in this contested case are the Claimant, the United States and parties who are allowed to intervene by order.

3.

Court-Approved Mailing List.

A. The initial Court-approved mailing list for this case shall include all persons listed on Attachment E to this order. The list may be modified only by filing a motion with the Special Master to amend the Courtapproved mailing list. Litigants are responsible for using the current Court-approved mailing list.

- 15B.A copy of any pleading filed with the Clerk of the Apache County16Superior Court in this case shall be served upon each person listed on the17Court-approved mailing list.
 - C. Claimants wishing to be added or removed from the mailing list shall file a motion with the Special Master. Parties allowed to intervene will be automatically added to the Court-approved mailing list.
 - D. The Clerk of the Court will send copies of all minute entries and orders issued in this case to the parties listed on the Court-approved mailing list.
 - E. Claimants who would like to receive courtesy copies of minute entries and orders may request inclusion on an email list by sending a request to emily.natale@jbazmc.maricopa.gov.
- 27 28

4. <u>Status Conference.</u> An initial status conference, the Forest Service shall be prepared to identify the land that it owns within the boundaries of the land included in WFR 33-56-DAB-17. The Arizona Game and Fish Department shall be prepared to identify the sources and places of water it seeks to divert for a hatchery.

The Status Conference shall be held **on March 2, 2023 at 2:15 p.m.** The Status Conference shall be held using the Court Connect program. Instructions for Court Connect are attached as Attachment F. If you receive this Order by email, click on the red box "Join Court Connect Hearing" on the attached instructions to make an appearance. If you do not receive this Order by email, log into the Court Connect program on the internet by typing https://tinyurl.com/specialwatermaster. If you do not have access to the internet, you may attend telephonically using the telephone number and access code included in the instructions for Court Connect. Alternatively, you may attend telephonically using the following instructions:

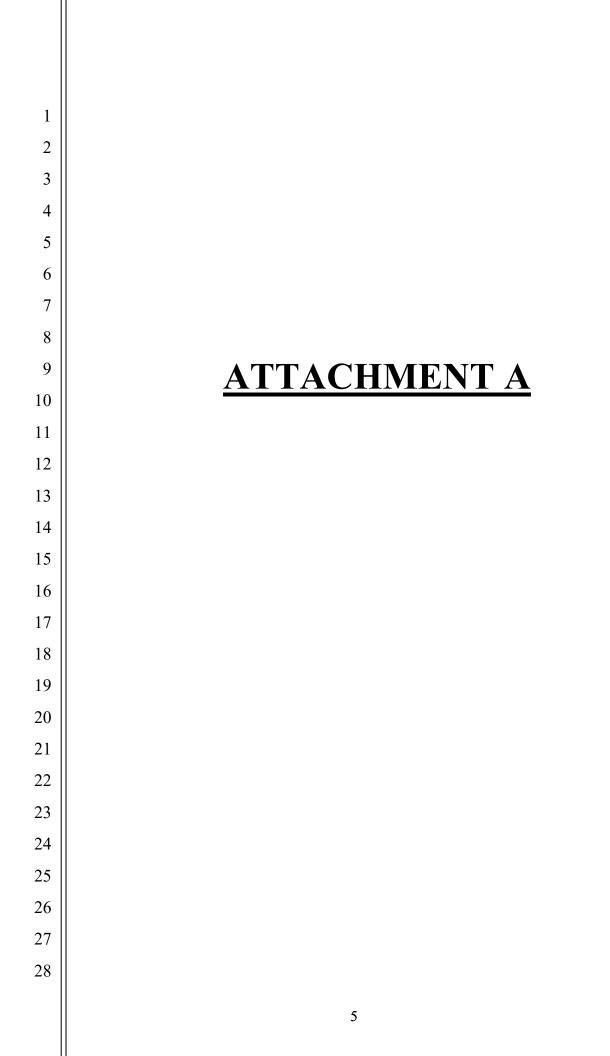
5 Instructions for telephonic appearance: Dial: 602-506-9695 (local) 6 1-855-506-9695 (toll free long distance)

Dial Participant Pass Code 357264#

SUSAN WARD HARRIS Special Master

On November 4, 2022, the original of the foregoing was delivered to the Clerk of the Apache County Superior Court for
filing and distributing a copy to all persons listed on the Court-approved mailing list for this contested case, a copy of which is attached hereto as Attachment D, and to all persons listed on the Court-approved mailing list for CV 6417.

 Emily Natale



LAND OWNER	WATERSHED FILE ND.
FS - APACHE-SITGREAVES	033-56-DAB-017

APPLICABLE FILINGS AND DECREES

CLEARLY STATED INFORMATION FROM FILINGS AND DECREES

. 1

	FILING		QUANTITY	USE LI	DCATION	CLAIM	DIVERSION	LOC	ATION T
FILING NUMBER	STATUS	USES	IN AFA	SECTION	TWNP RNGE	DATE	SECTION	TWNP	RNGE
					the set of				
39-0088150		REC/FISH/WLDLF	5.00	NENW04	080N 230E	. 1933			
50	AMENDED								1
44-0001118	CERTIF.	REC/FISH/WLDLF	1809.49	NENW04	080N 230E	1930	NWNE04	080N	230E

DWR ANALYSIS OF FILINGS AND DECREES

FILING NUMBER	USES CLAIMED OR REFERENCED	USES FOUND BY DWR	APPLIES TO DIVERSIONS	APPLIES	TO	PWR	NUMBERS
				-1			
39-0088150	COMMERCIAL/IND	NONE	D01, S01				
44-0001118	COMMERCIAL/IND	NONE	D01, S01				
			10000000000000000000000000000000000000				

DIVERSIONS

	LOCATION			DRAINAGE AREA/				
DIV #	SECTION	TWNP	RNGE	WATER SOURC	E NAME	DIVERSION NAME	REMARKS	
DO1	SENWNE04	080N	230E	BILLY CREEK		BILLY CREEK DIV.	SHARED	
501	SWNENE04	OBON	230E	BILLY CREEK		PINETOP SPRING	SHARED	

- SHARED USES AND DIVERSIONS

** WATER FROM DO1 IS SHARED WITH THESE ADDITIONAL FILES: 033-56DAB-1

** WATER FROM SO1 IS SHARED WITH THESE ADDITIONAL FILES: 033-56DAB-1

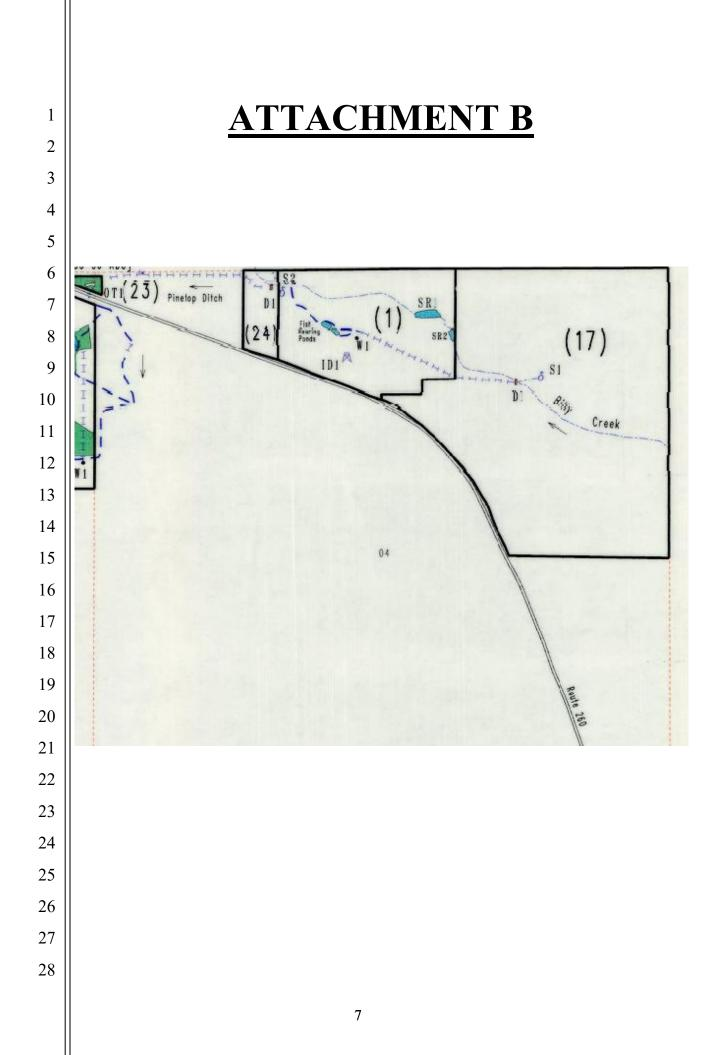
EXPLANATION

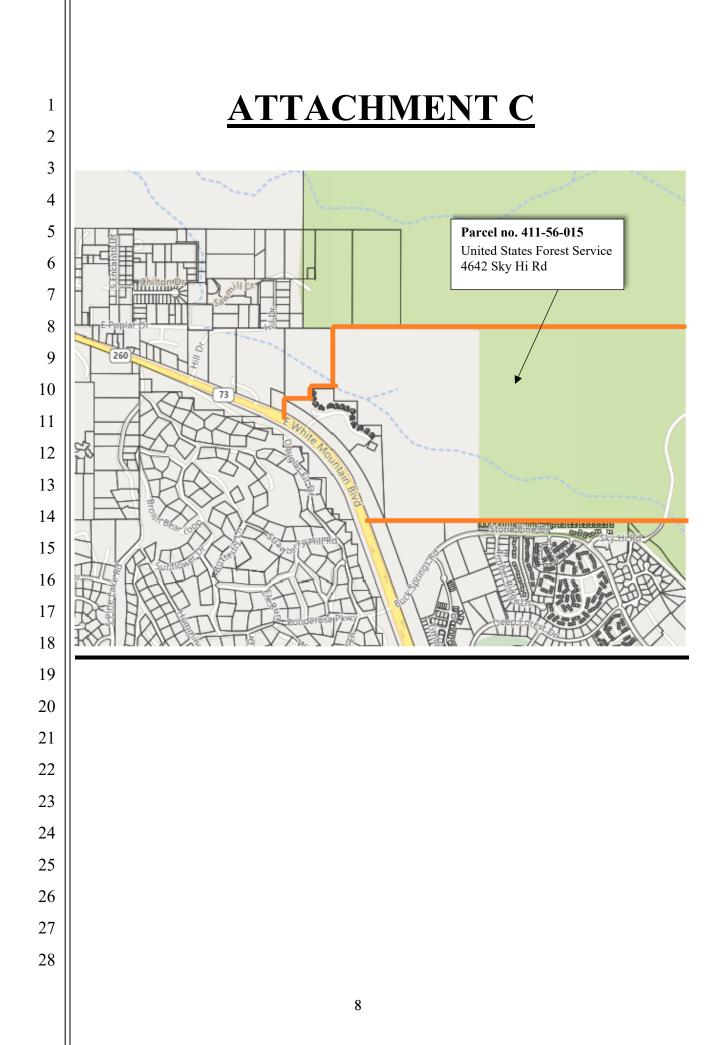
FILINGS AND DECREES

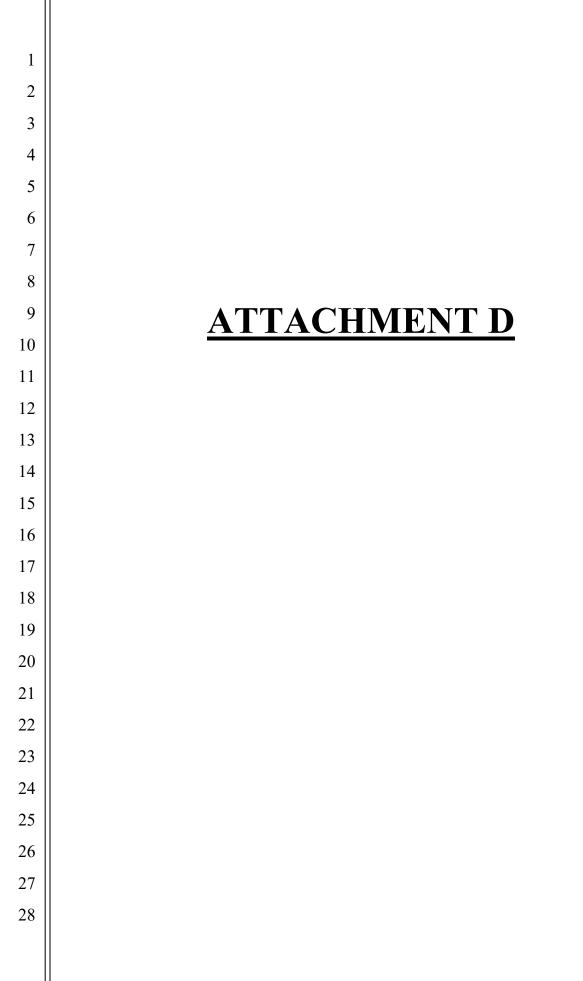
FILINGS 39-88150 & 4A-1118 CLAIM A DIVERSION FROM PINETOP SPRINGS AT BILLY CREEK TO SUPPLY WATER TO THE ARIZONA GAME AND FISH DEPARTMENT'S PINETOP FISH HATCHERY REFER TO W.F.R. # 033-56-DAB-1). U.S. FOREST SERVICE FILINGS FOR STOCKWATERING AND WILDLIFE USE FROM PINETOP SPRINGS ARE REPORTED IN THE BLUE RIDGE GRAZING ALLOTMENT WATERSHED FILE REPORT (REFER TO W.F.R. # 033-56-1)

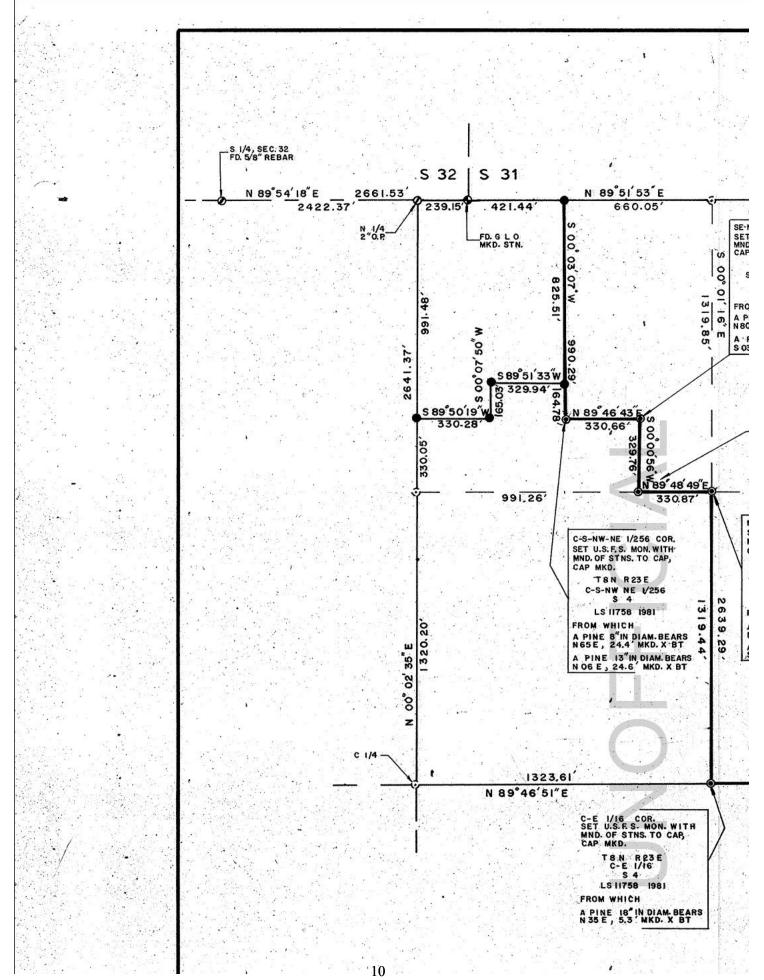
DIVERSIONS

D1 - BILLY CREEK DIVERSION. THIS DIVERSION SUPPLIES WATER TO THE PINETOP FISH HATCHERY. S1 - PINETOP SPRINGS DIVERSION. THIS DIVERSION CONVEYS WATER FROM PINETOP SPRINGS TO THE BILLY CREEK DIVERSION DAM. FROM THE DIVERSION DAM, THE WATER IS PIPED 1500 FT. TO THE HATCHERY. BOTH. DIVERSIONS ARE OPERATED BY THE ARIZONA GAME AND FISH DEPARTMENT (REFER TO W.F.R. #033-56-DAB-1). FOR MORE INFORMATION ON THE PINETOP FISH HATCHERY, SEE UNUSUAL CIRCUMSTANCES REPORTS IN VOLUME 1.









ATTACHMENT E

2		
3	A image Demonstrate of Western Demonstrate	
4	Arizona Department of Water Resources Kimberly R. Parks and Kome Akpolo	R. Lee Leininger Andrew Guarino
	1110 West Washington, Suite 310	Vanessa Boyd Willard
5	Phoenix, AZ 85007	U.S. Department of Justice
6		Natural Resources Section
_	Arizona Game and Fish Department Habitat Branch-Land & Water Program	999 18th Street, So Terrace, Suite 370 Denver, CO 80202
7	5000 West Carefree Highway	Deliver, CO 80202
8	Phoenix, AZ 85086	Special Master Susan Ward Harris
9		Superior Court of Arizona
9	Office of the Arizona Attorney General	201 W. Jefferson Street
10	Carrie Brennan and Kevin Crestin Natural Resources Section	Courtroom 301 Phoenix, AZ 85003
11	2005 North Central	Fildellix, AZ 85005
	Phoenix, AZ 85004	Mark J. Widerschein
12		US Dept of Justice – ENRD
13	Clerk of the Superior Court	Natural Resources Section
	Apache County P. O. Box 365	PO Box 7611 Washington, DC 20044
14	St Johns, AZ 85936	washington, DC 20044
15		
16	United States of America	
	P. O. Box 607	
17	Albuquerque, New Mexico 87103	
18		
19		
20		
21		
22		
23		
24		
25		
26		
27		
28		

1	
2	
3	
4	
5	
6	
7	
8	ATTACHMENT F
9	
10	
11	
12	
13	
14	
15	
16	
17	
18	
19	
20	
21	
22	
23	
24	
25	
26	
27	
28	



Court Connect Hearing Notice for In re FS-Apache Sitgreaves National Forest – AZ Game & Fish

This hearing will be conducted through the new Court Connect program offered by the Superior Court of Arizona in Maricopa County. This new and innovative program allows Court participants to appear online, rather than in a physical courtroom. Hearings are preferably conducted by videoconference but can also be conducted by phone. Lawyers (and self-representing litigants) are responsible for distributing this notice to anyone who will be appearing on their behalf.

All participants must use the JOIN COURT CONNECT HEARING button or the dial in information below to participate.

Participants: Please follow the steps below to participate in the remote proceeding.

- 1. Click the JOIN COURT CONNECT HEARING button below.
- 2. Enter your full name and role in name field.
- 3. Wait for the facilitator to admit you to the proceeding.

Remember to keep this email handy so you can use it to participate in the following proceeding.

Case Name: In re FS-Apache Sitgreaves National Forest – AZ Game & Fish Contested Case No. CV6417-33-7123

Start Date/Time: March 2, 2023 at 2:15 p.m.

JOIN COURT CONNECT HEARING

Dial-in Information: +1 917-781-4590

Private Dial-in Information: for privacy purposes, you can block your phone number by dialing *67 +1 917-781-4590

Dial-in Access Code: 688 970 203#

Tiny URL: https://tinyurl.com/specialwatermaster

To ensure an optimal experience, please review the brief Court Connect training prior to the hearing: Here

