IN THE SUPERIOR COURT OF THE STATE OF ARIZONA IN AND FOR THE COUNTY OF MARICOPA

IN RE THE GENERAL
ADJUDICATION OF ALL RIGHTS
TO USE WATER IN THE GILA RIVER
SYSTEM AND SOURCE

W-1, W-2, W-3, W-4 (Consolidated)

Contested Case No. W1-11-2128

ORDER TO FILE STIPULATED ABSTRACTS OR STATUS REPORT

CONTESTED CASE NAME: In re Robin L. and Linda M. Richey

HSR INVOLVED: San Pedro River Watershed Hydrographic Survey Report

DESCRIPTIVE SUMMARY: Stipulated abstracts or status report due October 18, 2022.

NUMBER OF PAGES: 13

DATE OF FILING: August 31, 2022

This contested case had been consolidated with *In re St. David Irrigation District*, contested case W1-11-1675. It was severed by Order dated August 30, 2022, in accordance with Case Management Order dated July 21, 2022, governing the second phase of that consolidated case. The purpose of this proceeding is to adjudicate all of the claimed water rights and resolve all of the objections filed in this contested case W1-11-2128.

This case will adjudicate the claims for water rights and resolve objections to Watershed File Report and Zone 2 Well Report 112-17-DBB-23 (collectively "Report") published in the Final San Pedro River Watershed Hydrographic Survey Report (1991). The Report identified potential water rights for domestic and irrigation uses for land located in Section 6 Township 18S Range 21E. The identified sources of water for the identified uses are surface water from the San Pedro River and two wells operated by the St. David Irrigation District. A copy of the Report is attached as Attachment A. A copy of the map prepared for the Report is attached as Attachment B.

Robin or Linda Richey filed Statements of Claimant 39-3460 and Jim and Gwen Mayberry filed Statement of Claimant 39-4012. St. David Irrigation District filed Statements of Claimant 39-6593 and 39-6594 that include land located in Section 6 Township 18S Range 21E in its description of "Place of Use." Arizona Department of Water Resources prepared Watershed File Report 112-17-088 that discussed the results of its investigation of the water uses on the land shown on Attachment B.

The St. David Irrigation District has identified the land as Cochise County tax parcels 121-15-024 and 121-15-025A. The Cochise County Assessors' Office identifies the landowners of those tax parcels as Cochise County Investments LLC. Copies of the maps prepared by the Cochise County Assessors' Office are attached as Attachment C. A copy of the map prepared by Arizona Department of Water Resources that identifies the tax parcels included in the Report is attached as Attachment D.

The public records maintained by the Arizona Department of Water Resources do not contain assignments of any of the Statements of Claimant. The public records maintained by the Arizona Department of Water Resources do not contain Statements of Claimant filed by Cochise County Investments LLC.

28

IT IS ORDERED:

- 1. Contested Case. This contested case will address the Statements of Claimant identified above and the objections that were filed to Watershed File Report and Zone 2 Well Report 112-17-DBB-23 published in the Final San Pedro River Watershed Hydrographic Survey Report (1991) and Watershed File Report 112-17-088. Copies of objections can be found under the case name and number on the following website: http://www.superiorcourt.maricopa.gov/SuperiorCourt/GeneralStreamAdjudication/whatsNew. asp
- 2. <u>Litigants</u>. The litigants in this contested case are the Claimants, St. David Irrigation District, the current landowners, all persons who filed objections to the Watershed File Report and Zone 2 Well Report 112-17-DBB-23, all persons who filed objections to Watershed File Report 112-17-088, and claimants allowed to intervene by order.

3. <u>Court-Approved Mailing List.</u>

- A. The initial Court-approved mailing list for this case shall include all persons listed on Attachment D to this order. The list may be modified only by filing a motion with the Special Master to amend the Court-approved mailing list.

 Litigants are responsible for using the current Court-approved mailing list.
- B. A copy of any pleading filed with the Clerk of the Maricopa County Superior Court in this case shall be served upon each person listed on the Courtapproved mailing list.
- C. Claimants wishing to be added or removed from the mailing list shall file a motion with the Special Master. Parties allowed to intervene will be automatically added to the mailing list.

	11
1	
2	
3	
4	
5	
6	
7	
8	
9	
10	
11	
12	
13	
14	V
15	1
16	
17	
18	
19	
20	
21	
22	-
23	-
24	
25	
26	
27	1

4. <u>Stipulation or Status Report.</u> Stipulated abstracts or, if no agreement can be reached among the parties, a status report shall be filed by the St. David Irrigation District by **October 18, 2022**.

SUSAN WARD HARRIS

Special Master

On August 31, 2022, the original of the foregoing was delivered to the Clerk of the Maricopa County Superior Court for filing and distributing a copy to all persons listed on the Court-approved mailing list for this contested case, a copy of which is attached hereto as Attachment D.

Emily Natale

ATTACHMENT A

LAND OWNER

WATERSHED FILE REPORT NUMBER

RICHEY, ROBIN L.

112-17-DBB-023

& LINDA M.

APPLICABLE FILINGS AND DECREES

CLEARLY STATED INFORMATION FROM FILINGS AND DECREES W1-11-2128

	FILING		QUANTITY	USE L	OCATI	ON	CLAIM	DIVERSION	N LOC	ATION
FILING NUMBER	STATUS	USES	IN AFA	SECTION	TWNP	RNGE	DATE	SECTION	TWNP	RNGE
39-0003460		IRRIGATION	100.00	NWSWNEO6	1805	210E	1881	NESW04	1905	210E
		DOMESTIC	1.00					SWNWNE06	1805	210E
		STOCK	. 22							HAND AND BURE
39-0004012		IRRIGATION	214.00	NENENWO6	1805	210E	1898	NWNWNE06	1805	210E
		DOMESTIC	1.00	NWNWNE06	1805	210E				
		STOCK	1.00							

DWR ANALYSIS OF FILINGS AND DECREES

FILING NUMBER	USES CLAIMED OR REFERENCED	USES FOUND BY DWR	APPLIES TO DIVERSIONS	APPLIES TO PWR NUMBERS
39-0003460	IRRIGATION DOMESTIC	IRRIGATION DOMESTIC	D01,W01,W99	DMOO1, IROO1
	STOCK	INCIDENTAL		
39-0004012	IRRIGATION	IRRIGATION	WO1	DMO01, IROO1
	DOMESTIC	DOMESTIC		
	STOCK	INCIDENTAL		

DIVERSIONS

- 04	_	-		-	-	-		
L	u	C	д	1	1	u	N	

DIV #	SECTION	TWNP	RNGE	DIVERSION NAME	WATER SOURCE AND CLASSIFICATION
DO1	NENWSW04	1905	210E	ST. DAVID I.D. DITCH	SURFACE WATER: SAN PEDRO RIVER
WO1		10/15/15/15/15		UNNAMED	SHARED GROUNDWATER : ZONE 2
W99	NWSW28	1805	210E	ST. DAVID I.D. WELLS	GROUNDWATER : ZONE 2

USES

	LOCA	NOITA		SUPPLIED BY		PHOTO	SOURCE	
PWR #	SECTION	TWNP	RNGE	DIVERSIONS	WATER SOURCES	DATE	CHANGE	FACILITY NAME
DMQQ1	SWNWNE06	1805	210E	WO1	GROUNDWATER : ZONE 2		NO	
IRO01	NWNE06	1805	210E	DO1, WO1, W99	SURFACE WATER	1935	NO	
	SWNE06	1805	210E		GROUNDWATER : ZONE 2	357		

SHARED USES AND DIVERSIONS

- ** DIVERSION DO1 OPERATED BY THE ST DAVID IRRIGATION DISTRICT (FILE 112-17-88) SUPPLIES WATER TO PWRS IN THIS FILE.
- ** DIVERSION W99 OPERATED BY THE ST DAVID IRRIGATION DISTRICT (FILE 112-17-88) SUPPLIES WATER TO PWRS IN THIS FILE.

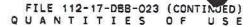
PWR SUMMARY

ADDITCARIE ADDITCARIE

PWR #	ADJ FILINGS				IS FOR		1000 DE 2000 PC-1	WATER SOURCES A	ND CLASSIFICATIONS
DMO01	39-0003460	NONE						GROUNDWATER :	ZONE 2
IRO01	39-0003460 39-0004012	NONE	1881	ST.	DAVID	I.D.	INFO.	SURFACE WATER: GROUNDWATER :	SAN PEDRO RIVER ZONE 2

6

*ADDADENT STORT HEE DATE:



CONTINUATION OF PAGE: 303

PWR #	QUANTIFICATION TYPE	ACRES	CROP TYPE	EFF	WATER DUTY	ESTIMATED VOLUME	REMARKS
DMOO1							SEE VOLUME 1 - GENERAL ASSESSMENT
IR001	MAX. OBSERVED REGIONAL MAX. POTENTIAL	10.9 10.9 10.9	PERM. PSTR AVE. CROP ALFALFA	45% 50% 45%	7.0 AF/AC 5.4 AF/AC 7.4 AF/AC	76.3 AFA 58.9 AFA 80.7 AFA	

EXPLANATION

DIVERSIONS

D1 - DIVERSION FROM THE SAN PEDRO RIVER INTO THE ST. DAVID IRRIGATION DISTRICT DITCH. W1 - WELL PROVIDES WATER FOR IRRIGATION, DOMESTIC, AND STOCKWATERING USES.
W99 - WELLS W1 & W2, WHICH ARE OWNED AND OPERATED BY THE ST. DAVID IRRIGATION DISTRICT (SDID),
ARE USED TO SUPPLEMENT SURFACE WATER DIVERTED FROM THE SAN PEDRO RIVER BY SDID DIVERSION D1 FOR
IRRIGATION USES WITHIN THE DISTRICT.

USES AND RESERVOIRS

DM1 - DOMESTIC USE. IR1 - IRRIGATED PASTURE.

PWR SUMMARY

FILINGS MADE BY THE ST. DAVID IRRIGATION DISTRICT ALSO APPLY TO IRRIGATION USES (IR1) ON THIS PROPERTY. FOR MORE INFORMATION ON THE ST. DAVID IRRIGATION DISTRICT, SEE THE MAJOR USERS REPORTS IN VOLUME 1.

PAGE: 328

LAND OWNER

ZONE 2 WELL REPORT NUMBER

RICHEY, ROBIN L.

& LINDA M.

112-17-DBB-023

WELLS WELL NAMES

WELL LOCATION

SECTION TWNP RNGE WATER USES SERVED REMARKS W1-11-2128

-----WO1

UNNAMED

SWNWNEO6 1805 210E DMOO1, IROO1 ST. DAVID I.D. WELLS NWSW28 180S 210E IROO1

SHARED

WATER USE NUMBERS

SECTION TWNP RNGE DATE BASIS FOR DATE

WATER USE LOCATION *** APPARENT FIRST USE *** APPAR. ANNUAL ACRES VOLUME USED

IRRIGATED

DMOO1

W99

IR001

SWNWNEO6 180S 210E NWNEO6 1805 210E SWNEO6 180S 210E

1881 ST. DAVID I.D. INFO.

58.9 AFA

10.9

APPLICABLE STATEMENTS DF CLAIMANT

APPLIES TO:

APPLIES TO:

WELLS ------ WATER USES

39-0003460

WO1, W99

DM001, IR001

39-0004012

WO1

DM001, IR001

EXPLANATION

THE APPARENT ANNUAL VOLUME REPORTED FOR IROO1 IS PARTIALLY SUPPLIED BY SURFACE WATER.

** WATER FROM W99 FOUND IN FILE (112-17-88) IS USED IN THIS FILE.

W1 - WELL PROVIDES WATER FOR IRRIGATION, DOMESTIC, AND STOCKWATERING USES.

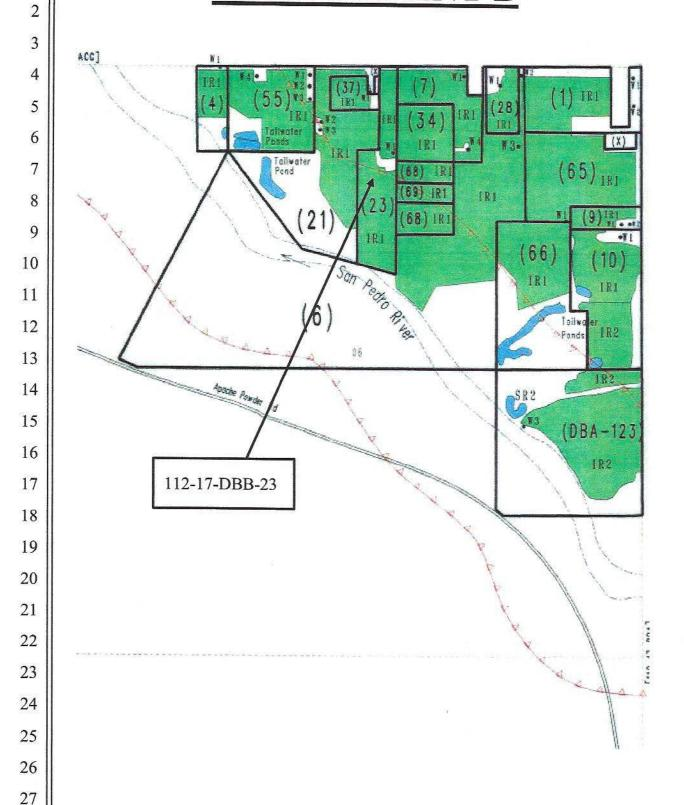
W99 - WELLS W1 & W2, WHICH ARE DWNED AND OPERATED BY THE ST. DAVID IRRIGATION DISTRICT (SDID).

ARE USED TO SUPPLEMENT SURFACE WATER DIVERTED FROM THE SAN PEDRO RIVER BY SDID DIVERSION D1 FOR IRRIGATION USES WITHIN THE DISTRICT.

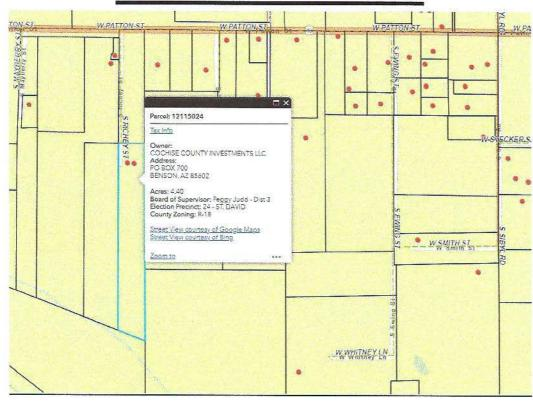
DM1 - DOMESTIC USE.

IR1 - IRRIGATED PASTURE.

ATTACHMENT B

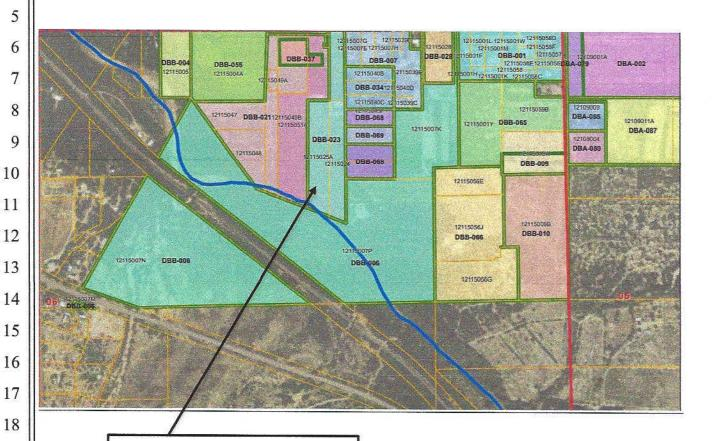


ATTACHMENT C





ATTACHMENT D



112-17-DBB-023 w/ tax parcels

ATTACHMENT E

2		
3	Arizona Department of Water Resources	
4	Kimberly Parks	Gila River Indian Community
4	P. O. Box 36020	Linus Everling and Thomas L. Murphy
5	Phoenix, AZ 85067	Office of the General Counsel
	Control control of a service of the	P. O. Box 97
6	ASARCO Incorporated	Sacaton, AZ 85147
7	Lauren J. Caster	
/	Fennemore Craig, P.C.	Jennie Winkler & Kelly Schwab
8	2394 East Camelback Road	City of Chandler
Ĭ	Suite 600	City Attorney's Office
9	Phoenix, AZ 85016-3429	Mail Stop 602, P. O. Box 4008
		Chandler, AZ 85244-4008
10	BHP Copper, Inc.	* ***
11	John D. Burnside	Jim Esker Mayberry
11	Snell & Wilmer, L.L.P.	Rt. 1 Box 91
12	400 E. Van Buren Street, Ste 1900	St. David, Arizona 85630
	Phoenix AZ 85004	
13		Robin and Linda Richey
1.4	Charles Cahoy	Rt. 1
14	City of Phoenix	Box 95
15	200 W. Washington 13th Flr.	St. David, Arizona 85630
	Phoenix, AZ 85003	
16		San Carlos Apache Tribe
	City of Mesa	Joe P. Sparks and Laurel A. Herrmann
17	Wilbert J. Tabel	The Sparks Law Firm, P.C.
18	City Attorney's Office	7503 First Street
10	P. O. Box 1466	Scottsdale, Az 85251-4573
19	Mesa, AZ 85211-1466	
		Tonto Apache Tribe
20	Clerk of the Superior Court	Richard Palmer, Jr., Jeremiah Wiener
21	Maricopa County	And Lauren Mulhern
21	Attn: Water Case	Rosette, LLP
22	601 West Jackson Street	565 W. Chandler Blvd. Suite 212
	Phoenix, AZ 85003	Chandler, AZ 85225
23		
24	Cochise County Investments LLC	Yavapai Apache Nation
24	P.O. Box 700	S. Montgomery, R. Interpreter, J. Tomkus
25	Benson, Az 85602	Montgomery & Interpreter, Plc
	Carrier (Igh) David to Sport the Holado	3301 E. Thunderbird Road
26	D. A. Brown, J. Albert Brown, Amy Brown	Phoenix, AZ 85032
~~	Garrett W. Perkins	
27	Brown & Brown Law	

	and was some were receipt or a
1	Salt River Valley Water Users Association, Salt River Project Agricultural
2	Improvement and Power District John B. Weldon, Jr. and Mark A. McGinnis
3	Salmon, Lewis & Weldon PLC
4	2850 E Camelback Rd, Ste. 200 Phoenix, AZ 85016
5	
6	Special Master Susan Ward Harris Superior Court of Arizona
7	201 W. Jefferson Street
8	Suite 3A Phoenix, AZ 85003
9	
10	
11	
12	
13	
14	
15	
16	
17	P.
18	
19	
20	
21	
22	
23	
24	
25	
26	
	I .

United States
Josh Edelstein Phoenix Field Solicitor
Office of the Solicitor
U.S. Department of the Interior
Sandra Day O'Connor U.S. Courthouse
Ste. 404 401 W. Washington St., SPC 44
Phoenix, AZ 85003