Alaska Mapper for Miners



Reference Guide to Claim Sketch/Maps August 2024

Division of Mining, Land and Water Mineral Property Management





Bob Wick/Bureau of Land Management in Anchorage Daily News, Aug. 21, 2019

This tool is for state of Alaska mining claim location notice maps and is a graphical representation and only intended for uses as described in 11 AAC 86.215(a)(7). This map may not include all relevant information due to scales and or data limitations. The commissioner may make corrections and alterations of this map to maintain accuracy [AS 38.08.62 (d)] This map is being developed as directed in AS 38.05.185-275, and corresponding regulations under Alaska Administrative Code Chapter 11.

For more information on Mining visit: <u>DMLW Mining Section</u> https://dnr.alaska.gov/mlw/mining/

Please call 907-269-8642 with your questions.



Getting Started

Do your Research!

Mineral Property Management: 907-269-8642

Doing your research:

Mining Factsheets are the first place

to start!

CLICK HERE

https://mapper.dnr.alaska.gov



Welcome to the Alaska Mapper

Interactive access to State of Alaska land records

Query, research and verify state land ownership and land use. The information displayed is for graphic illustration only. Source documents remain the official record. Consult the DNR Land Administration System (LAS) case file or the Recorders Office for additional information.

Additional help on how to use Alaska Mapper is available in the User Guide, the Alaska Mapper Story Map, and at the DNR Public Information Centers located in Anchorage, Fairbanks and Juneau.

Updates and New Features

9/14/2021 - Base Layer Updates

8/13/2021 - Added new "Hunt Planning Map" in the "Parks and Recreation" Map Category

- - ADFG Areas Closed to Hunting
 - ADFG Areas Closed to Trapping ADFG AWC Lake Events
 - ADFG AWC Species
- ADFG Controlled Use Areas
- ADFG Game Management Subunits
- ADFG Special Management Units

| L | | |
|---|--|--|
| | | |
| | | |
| | | |
| | | |
| | | |

products or their appropriateness for any user's purposes. In no event will the State of Alaska be liable for any incidental, indirect, special, consequential or other damages suffered by the user or any other person or entity whether from the use of the electronic services or products, any failure thereof or otherwise, and in no event will the State of Alaska's liability to the requestor or anyone else exceed the fee paid for the electronic service or product



Mineral Property Management: 907-269-8642



4/20/2023 - Added link to Alaska Mapper Web User Guide (Story Map) to Help and Resources panel

5/11/2022 - Changed default Base Map to "ArcGIS USA Topo Map"

Removed Alaska High Res Imagery and SDMI BDL

Added AK RGB High Resolution and AK CIR High Resolution

8/13/2021 - Added multiple external ADF&G layers in the "External Layers" Layer Category

Log in with MyAlaska

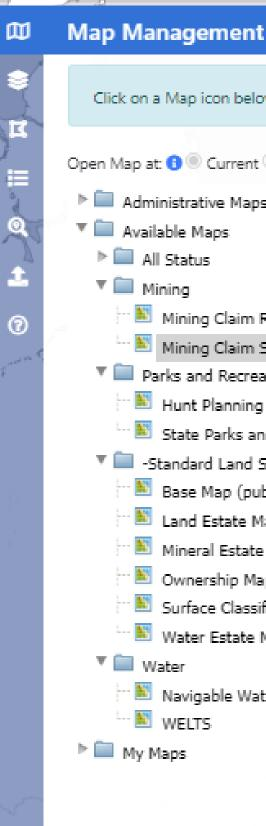
Log in with SOA

Launch Alaska Mapper



Once you've launched Alaska Mapper:

1. Loading the miners claim sketch/map selection





Mineral Property Management: 907-269-8642

Click on a Map icon below to load

Open Map at: 1 Current O Saved O Statewide

- Administrative Maps

 - Mining Claim Research Map (public)
 - 🗥 🖺 Mining Claim Sketch Map (public)
- Parks and Recreation
- 🗄 🔛 Hunt Planning Map
- 📓 State Parks and Trail Map
- Standard Land Status Maps-
- Base Map (public)
- 📓 Land Estate Map (public)
- --- 🎦 Mineral Estate Map (public)
- Map (public)
- Surface Classification Map (public)
- --- 题 Water Estate Map (public)
- 🗆 题 Navigable Waters



2. Miner's base map

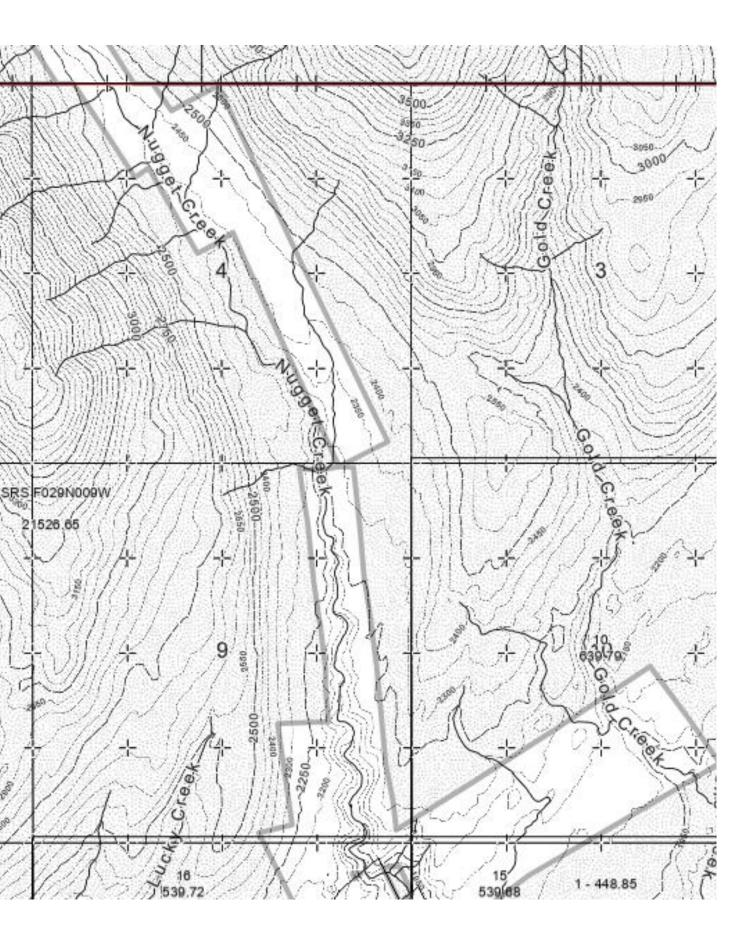
Click on the "Layer -Management"

Click on the "Base Map"

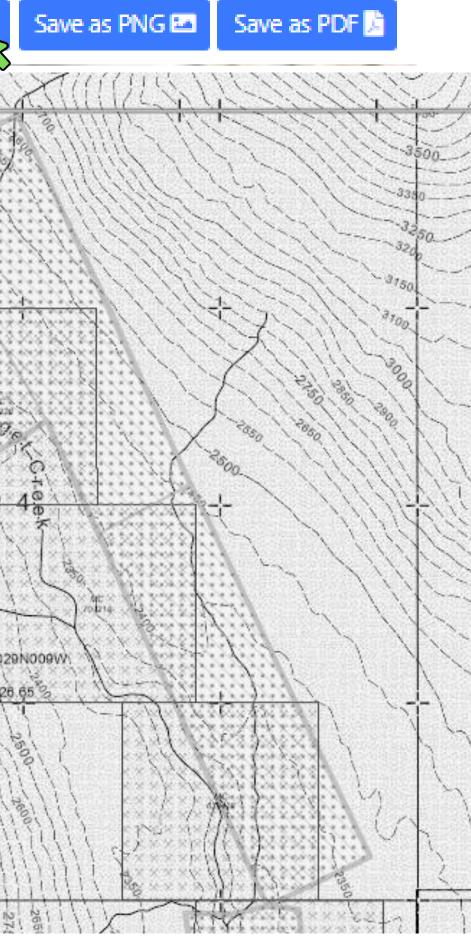
The Miner's base map should be printed in black & white, for recording purposes.

| 8 | Layer Management | | |
|-----|-----------------------------------------------------------------------------------------------------------------------------------------------------------------------------------------------------------------------------------------------------------------------------------------------------------------------------------------------------------------------------------------------------------------------------------------------------------------------------------------------------------------------------------------------------------------------------------------------------------------------------------------------------------------------------------------------------------------------------------------------------------------------------------------------------------------------------------------------------------------------------------------------------------------------------------------------------------------------------------------------------------------------------------------------------------------------------------------------------------------------------------------------------------------------------------------------------------------------------------------------------------------------------------------------------------------------------------------------------------------------------------------------------------------------------------------------------------------------------------------------------------------------------------------------------------------------------------------------------------------------------------------------------------------------------------------------------------------------------------------------------------------------------------------------------------------------------------------------------------------------------------------------------------------------------------------------------------------------------------------------------------------------------------------------------------------------------------------------------------------------------|---------|---|
| 12 | Base Map | | |
| | Mining Claim Sketch Base Map | | ~ |
| R | | | |
| - | Layer List | | |
| ł | VAL | | |
| 3 | Constant Layer Name | | |
| Δ. | Survey Boundary | • | Ť |
| | Mineral Order | - | |
|) | State Mining Claim State Mining Claim Second Location | | |
| n t | Claims Federal Mining Claims | 0 0 0 0 | |
| | ✓ ✓ ✓ ✓ State Prospecting Site | • | |
| | ► ✓ ✓ ✓ State Mining Pending | • | |
| | ► ✓ ✓ Permit or Lease - LE | 0 | |
| | ▶ 🗹 🗹 State Mining Lease | 0 | |
| | ▶ 🗹 🗹 Agreement, Settlement, Reconveyance | 0 | |
| | 🕨 🗹 🗹 Municipal Entitlement | 0 | |
| | Image: Second | 0 | |
| | 🕨 🗹 🗹 Mental Health Trust Land | • | |
| | Resource Sale | 0 | |
| | ► 🗹 🗹 State Tentatively Approved or Patented - / | | |
| | 🕨 🗹 🗹 State Selected or Top Filed Land - ME | • | |





| 3. Print your claim ske | etch map 3 Print Save as F |
|-------------------------------------------------------------------------------------------------------------------------------------------------------------------------------------------------------------------------------------------------------------------------------------------------------------------------------------------------------------------------------------------------------------------------------------------------------------------------------------------------------------------------------------------------------------------------------------------------------------------------------------------------------------------------------------------------------------------------------------------------------------------------------------------------------------------------------------------------------------------------------------------------------------------------------------------------------------------------------------------------------------------------------------------------------------------------------------------------------------------------------------------------------------------------------------------------------------------------------------------------------------------------------------------------------------------------------------------------------------------------------------------------------------------------------------------------------------------------------------------------------------------------------------------------------------------------------------------------------------------------------------------------------------------------------------------------------------------------------------------------------------------------------------------------------------------------------------------------------------------------------------------------------------------------------------------------------------------------------------------------------------------------------------------------------------------------------------------------------|--------------------------------------------------------------------------------------------------------------------------------------------------------------------------------------------------------------------------------------------------------------------------------------------------------------------------------------------------------------------------------------------------------------------------------------------------------------------------------------------------------------------------------------------------------------------------------------------------------------------------------------------------------------------------------------------------------------------------------------------------------------------------------------------------------------------------------------------------------------------------------------------------------------------------------------------------------------------------------------------------------------------------------------------------------------------------------------------------------------------------------------------------------------------------------------------------------------------------------------------------------------------------------------------------------------------------------------------------------------------------------------------------------------------------------------------------------------------------------------------------------------------------------------------------------------------------------------------------------------------------------------------------------------------------------------------------------------------------------------------------------------------------------------------------------------------------------------------------------------------------------------------------------------------------------------------------------------------------------------------------------------------------------------------------------------------------------------------------------------------------------|
| Point Image: Second | |
| Map Management | |
| Click on a Map icon below to load | |
| Open Map at: 1 Current Saved Statewide | MALLANT AND A |
| Administrative Maps | MADININ MARKENER |
| . Available Maps | and the second s |
| All Status | Milling (1) (1) X (1) (States of the second states |
| | |
| Mining Claim Research Map (public) | 113 MULLINDERKIN 3 GI |
| Parks and Recreation | 311(11))))))))(((1)) (1) (1) (1) (1) (1) |
| 🔛 Hunt Planning Map | |
| 🔤 🔤 State Parks and Trail Map | ABURES MULTININE ASSA |
| 🔻 🚞 -Standard Land Status Maps- | 2021/1/11/11/11/11/11/11/11/11/11/11/11/11 |
| Base Map (public) | SUMMER AND |
| 🔤 🔛 Land Estate Map (public) | STATISTICS STATISTICS STATISTICS |
| 👘 🔛 Mineral Estate Map (public) | USRS, F029N009WI |
| 🔤 Ownership Map (public) | 1 |
| 🔤 Surface Classification Map (public) | $\mathbb{R}^{(2)}$ |
| 🔤 Water Estate Map (public) | $\leq 2/1$ $(1)/1/1/1/1/((<))$ |
| V 🛄 Water | |
| Navigable Waters | |
| WELTS e | |
| My Maps | SS-ZUINNELS IT MUNICI |
| | |
| Remember! Printed maps must have one-inch (1") n | nargins on all sides! |





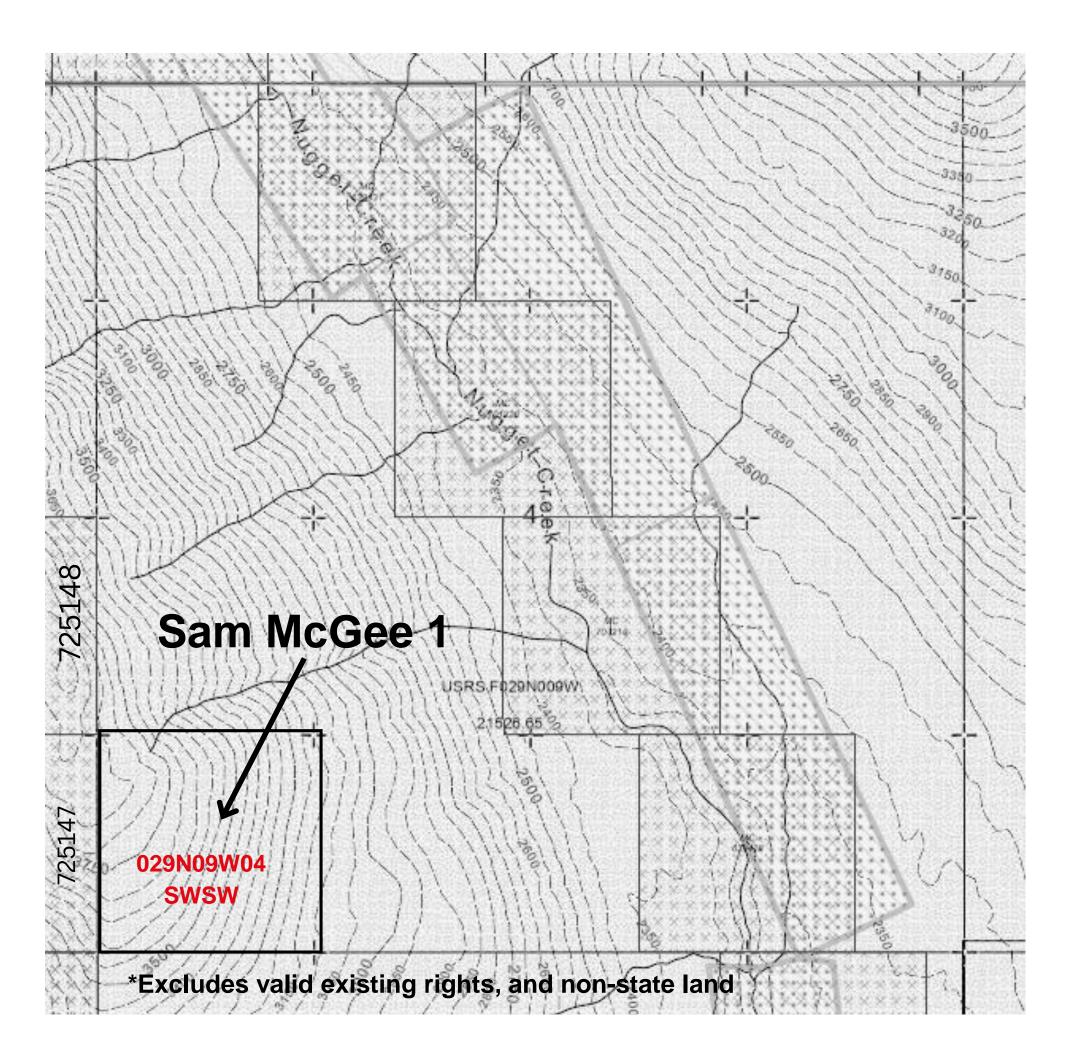
11 AAC 86.215(a)(7) - Claim Map/Sketch Requirements

(7) a map at an indicated scale of 1:63,360 (one inch = one mile) or a more detailed scale that shows the boundaries of the claim or leasehold location, the dominant physical features of the land, the surveyed section line or, if unavailable, the protracted section lines surrounding the location, and, to the best of the locator's knowledge, the relationship of the location to adjacent or contiguous mining claims, leasehold locations, mining leases, prospecting sites, mineral orders, and non-state land; if the locator is simultaneously recording contiguous locations, a single map showing all locations may be attached to one of the certificates of location and that certificate must be cross-referenced on each other certificate of location to which the map applies.





4. Draw your location boundaries





Saving your maps

To save a map in Alaska Mapper, you first need to be signed in:

You can Log in with a MyAlaska account, by clicking (1).

Once you've logged in, click the "Launch Alaska Mapper" button (2).





Welcome to the Alaska Mapper

Interactive access to State of Alaska land records

Query, research and verify state land ownership and land use. The information displayed is for graphic illustration only. Source documents remain the official record. Consult the DNR Land Administration System (LAS) case file or the Recorders Office for additional information.

Additional help on how to use Alaska Mapper is available in the User Guide, the Alaska Mapper Story Map, and at the DNR Public Information Centers located in Anchorage, Fairbanks and Juneau.

Updates and New Features

9/14/2021 - Base Layer Updates Removed Alaska High Res Imagery and SDMI BDL

8/13/2021 - Added new "Hunt Planning Map" in the "Parks and Recreation" Map Category

- ADFG Areas Closed to Hunting ADFG Areas Closed to Trapping
- ADFG AWC Lake Events
- ADFG AWC Species
- ADFG Controlled Use Areas
- ADFG Game Management Subunits
- ADFG Special Management Units

The State of Alaska makes no express or implied warranties (including warranties of merchantability and fitness) with respect to the character, function, or capa products or their appropriateness for any user's purposes. In no event will the State of Alaska be liable for any incidental, indirect, special, consequential or other damages suffered by the user or any other person or entity whether from the use of the electronic services or products, any failure thereof or otherwise, and in no event will the State of Alaska's liability to the requestor or anyone else exceed the fee paid for the electronic service or product.



Mineral Property Management: 907-269-8642

DEPARTMENT OF NATURAL RESOURCES

GOV State of Alaska

Search

4/20/2023 - Added link to Alaska Mapper Web User Guide (Story Map) to Help and Resources panel

5/11/2022 - Changed default Base Map to "ArcGIS USA Topo Map"

Added AK RGB High Resolution and AK CIR High Resolution

8/13/2021 - Added multiple external ADF&G layers in the "External Layers" Layer Category

Log in with MyAlaska

Log in with SOA

Launch Alaska Mapper



od in



Map Management

To save a map in Alaska Mapper, you must be signed in:



- Click in this field
- Name your custom map



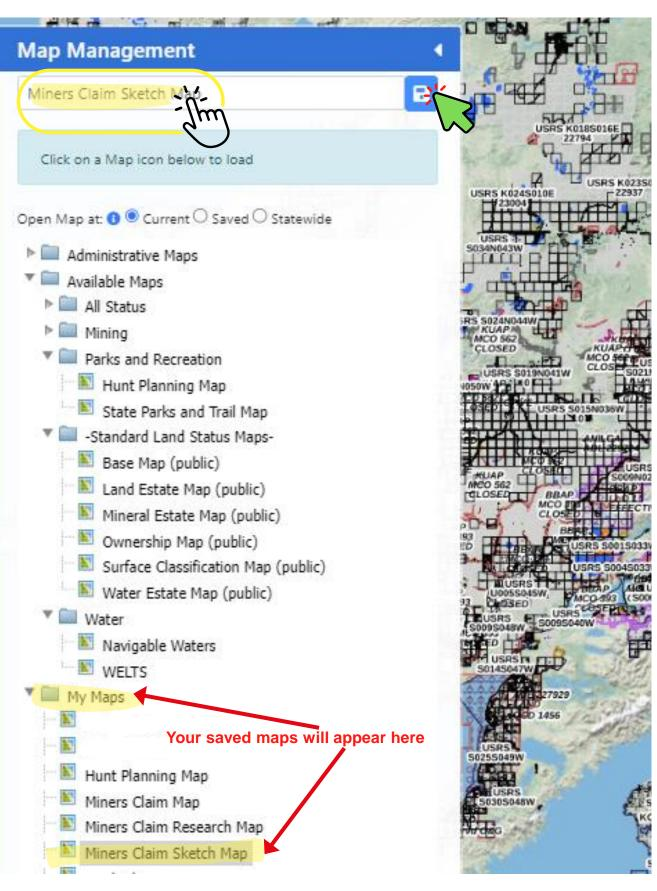








Mineral Property Management: 907-269-8642



m

5. Recording your Location Notice/Certificate

Before you record your Location Notice, did you: 1) Post your location(s) according to statute and regulations? a) You have <u>45 days from posting to record</u> your Location Notice/Certificate in the recording district in which your claim is located. b) Make sure your claim sketch/map has one-inch (1") margins on all sides 2) Pay your initial rent with the DNR Public Information Center? 3) Review your claim sketch/map, ensuring it conforms with 11 AAC 86.215(a)(7)

CLICK HERE M https://dnr.alaska.gov/ssd/recoff/



Mineral Property Management: 907-269-8642

Contact your DNR PIC!

| Anchorage PIC | Fairba |
|-----------------------------------|----------|
| Robert B. Atwood Building | 3700 A |
| 550 W. 7th Ave, Suite 1360 |) Fairba |
| Anchorage, AK 99501-356 | 1 Phone |
| Phone: (907) 269-8400 | Fax: (9 |
| Fax: (907) 269-8901 | TTY: 7 |
| TTY: 711 for Alaska Relay | or 1-8 |
| or 1-800-770-8973 | E-ma |
| E-mail: <u>dnr.pic@alaska.gov</u> | |



oanks PIC

- Airport Way banks, AK 99709-4699 he: (907) 451-2705 (907) 451-2706 711 for Alaska Relay 800-770-8973
- nail:<u>fbx-pic@alaska.gov</u>