

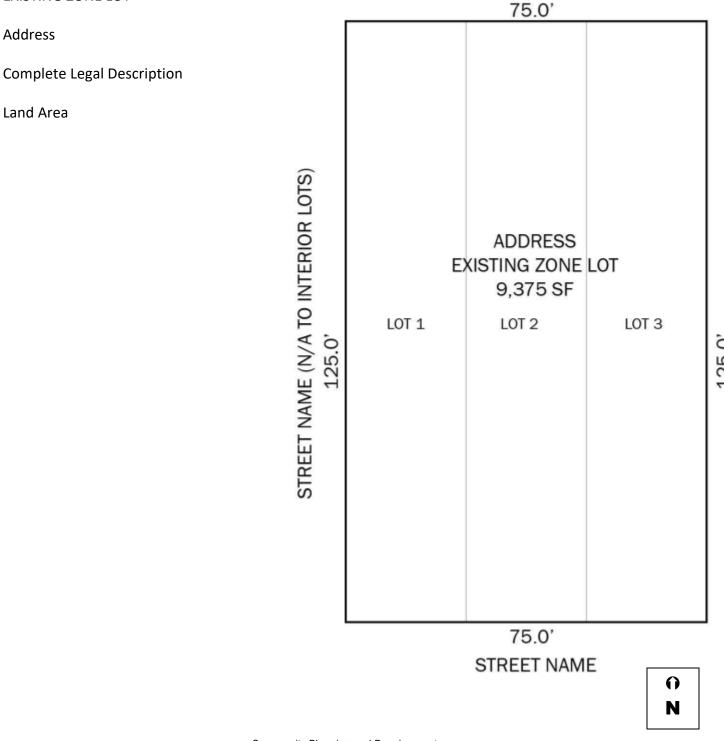
**EXISTING ZONE LOT** 

Address

# **Existing Zone Lot Example**

### **EXISTING ZONE LOT**

16' PUBLIC ALLEY



**Community Planning and Development** 201 W. Colfax Ave., Dept. 205 | Denver, CO 80202 www.denvergov.org/cpd p. (720) 865-2700

<sup>125.0&#</sup>x27;



## **Proposed Zone Lot A Example**

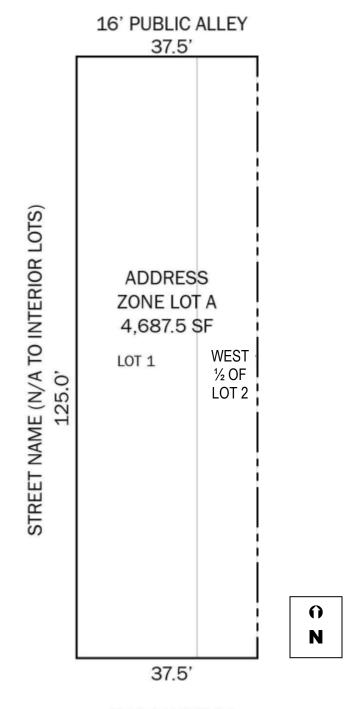
ZONE LOT A

Address

Complete Legal Description

Land Area

#### **PROPOSED ZONE LOT A**



STREET NAME

Community Planning and Development 201 W. Colfax Ave., Dept. 205 | Denver, CO 80202 www.denvergov.org/cpd p. (720) 865-2700



# **Proposed Zone Lot B Example**

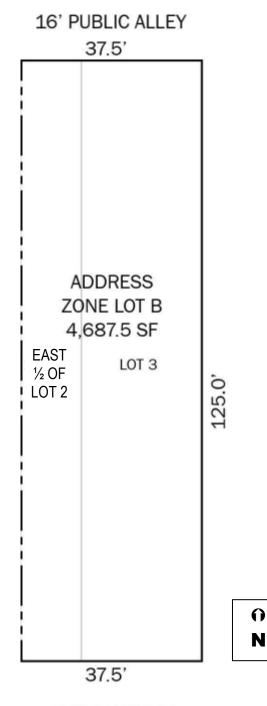
ZONE LOT B

Address

Complete Legal Description

Land Area

### **PROPOSED ZONE LOT B**



STREET NAME

Community Planning and Development 201 W. Colfax Ave., Dept. 205 | Denver, CO 80202 www.denvergov.org/cpd p. (720) 865-2700



## **Results of Zone Lot Amendment Example**

#### **RESULTS OF ZONE LOT**

16' PUBLIC ALLEY ZONE LOT A 37.5' 37.5' Address **Complete Legal Description** Land Area ZONE LOT B STREET NAME (N/A TO INTERIOR LOTS) Address **Complete Legal Description** ADDRESS ADDRESS ZONE LOT A ZONE LOT B Land Area 4,687.5 SF 4,687.5 SF LOT 1 LOT 2 LOT 3 125.0' 125.0' 37.5' 37.5' STREET NAME 0 Ν **Community Planning and Development** 201 W. Colfax Ave., Dept. 205 | Denver, CO 80202

201 W. Colfax Ave., Dept. 205 | Denver, CO 80202 www.denvergov.org/cpd p. (720) 865-2700