## **SEPA** ENVIRONMENTAL CHECKLIST

### Purpose of checklist:

Governmental agencies use this checklist to help determine whether the environmental impacts of your proposal are significant. This information is also helpful to determine if available avoidance, minimization or compensatory mitigation measures will address the probable significant impacts or if an environmental impact statement will be prepared to further analyze the proposal.

#### Instructions for applicants:

This environmental checklist asks you to describe some basic information about your proposal. Please answer each question accurately and carefully, to the best of your knowledge. You may need to consult with an agency specialist or private consultant for some questions. You may use "not applicable" or "does not apply" only when you can explain why it does not apply and not when the answer is unknown. You may also attach or incorporate by reference additional studies reports. Complete and accurate answers to these questions often avoid delays with the SEPA process as well as later in the decision-making process.

The checklist questions apply to <u>all parts of your proposal</u>, even if you plan to do them over a period of time or on different parcels of land. Attach any additional information that will help describe your proposal or its environmental effects. The agency to which you submit this checklist may ask you to explain your answers or provide additional information reasonably related to determining if there may be significant adverse impact.

#### Instructions for Lead Agencies:

Please adjust the format of this template as needed. Additional information may be necessary to evaluate the existing environment, all interrelated aspects of the proposal and an analysis of adverse impacts. The checklist is considered the first but not necessarily the only source of information needed to make an adequate threshold determination. Once a threshold determination is made, the lead agency is responsible for the completeness and accuracy of the checklist and other supporting documents.

#### Use of checklist for nonproject proposals: [help]

For nonproject proposals (such as ordinances, regulations, plans and programs), complete the applicable parts of sections A and B plus the <u>SUPPLEMENTAL SHEET FOR NONPROJECT ACTIONS (part D)</u>. Please completely answer all questions that apply and note that the words "project," "applicant," and "property or site" should be read as "proposal," "proponent," and "affected geographic area," respectively. The lead agency may exclude (for non-projects) questions in Part B - Environmental Elements –that do not contribute meaningfully to the analysis of the proposal.

# A. Background [help]

1. Name of proposed project, if applicable: [help]

Soda Pop E-600 CC/RW

2. Name of applicant: [help] Weyerhaeuser Company

3. Address and phone number of applicant and contact person: [help]

Weyerhaeuser Company, 1098 Muller Road, Pe Ell, WA 98572. Contact: Matt Friese (509-202-

- 4. Date checklist prepared: 8/12/2024 [help]
- 5. Agency requesting checklist: [help] **Washington State Dept. Natural Resources**
- 6. Proposed timing or schedule (including phasing, if applicable): 9/1/2024 9/1/2027
- 7. Do you have any plans for future additions, expansion, or further activity related to or connected with this proposal? If yes, explain. [help] no
- 8. List any environmental information you know about that has been prepared, or will be -Geotechnical Report is Available with prepared, directly related to this proposal. [help] FPA # 2942749 on FPARS and at the Region office. - SET Geology report submitted with the Forest Practice Application
- 9. Do you know whether applications are pending for governmental approvals of other proposals directly affecting the property covered by your proposal? If yes, explain, [help] no
- 10. List any government approvals or permits that will be needed for your proposal, if known. - FPA #2942749; available on FPARS and at the Region office. -JET [help]

Forest practice approval

11. Give brief, complete description of your proposal, including the proposed uses and the size of the project and site. There are several questions later in this checklist that ask you to describe certain aspects of your proposal. You do not need to repeat those answers on this page. (Lead agencies may modify this form to include additional specific information on project description.) [help]

This project entails the use of yarding corridors over and through Inner Gorge, Bedrock Hollow, - FPA # 2942749 indicates 69. Yacres of Even Aged Timber and Active deep-seated landslide features. Howest, Salvage, and Fiber Recovery (Totaling Approximately 2063 MBF and 290 Tous), 212 Feet of Road Construction and Z40 Cubic yards of Spoils - JET

12. Location of the proposal. Give sufficient information for a person to understand the precise location of your proposed project, including a street address, if any, and section, township, and range, if known. If a proposal would occur over a range of area, provide the range or boundaries of the site(s). Provide a legal description, site plan, vicinity map, and topographic map, if reasonably available. While you should submit any plans required by the agency, you are not required to duplicate maps or detailed plans submitted with any permit applications related to this checklist. [help]

Section 32 of T12N, R07W in Pacific County, WA Section 5 of T11N, R07W in PacificCounty, WA

- B. ENVIRONMENTAL ELEMENTS [help]
- Earth [help]

	a.	General	descrip	ption (	of the	site:	[help]
--	----	---------	---------	---------	--------	-------	--------

(	(circle one)	: Flat,	rolling.	hilly.	steer	slopes,	mountainous,	other	

- b. What is the steepest slope on the site (approximate percent slope)? [help] 80%
- c. What general types of soils are found on the site (for example, clay, sand, gravel, peat, muck)? If you know the classification of agricultural soils, specify them and note any agricultural land of long-term commercial significance and whether the proposal results in removing any of these soils. [help] silty-clay
- d. Are there surface indications or history of unstable soils in the immediate vicinity? If so, describe. [help] There are bedrock hollows as well as inner gorge and active deep-seated as described in the geology report provided with the forest practice application that have been bounded out.

   Beofech wich Report is available with FM # 2142749 on FPARS and at the Region office
- e. Describe the purpose, type, total area, and approximate quantities and total affected area of any filling, excavation, and grading proposed. Indicate source of fill. [help] na 2/2 feet of Road Construction and 2/12 feet of Spoils. Tet
- f. Could erosion occur as a result of clearing, construction, or use? If so, generally describe.

  [help] no
- g. About what percent of the site will be covered with impervious surfaces after project construction (for example, asphalt or buildings)? [help] **na**
- h. Proposed measures to reduce or control erosion, or other impacts to the earth, if any: [help] We are proposing to yard across unstable landform features, and will follow the mitigation measures proposed in the geology report. These include: 1) avoiding unstable areas as much as possible; 2) utilizing natural opening in the canopy to minimize damage to leave trees; 3) using the maximum lift safely available to the yarding system; 4) buck trees into log lengths where necessary to facilitate full suspension; 5) maintain full suspension over unstable features to avoid ground disturbance; 6) Only fall those trees necessary within unstable features to safely operate within yarding corridors.

#### 2. Air [help]

a. What types of emissions to the air would result from the proposal during construction, operation, and maintenance when the project is completed? If any, generally describe and give approximate quantities if known. [help]

#### diesel exhaust from heavy logging equipment

b. Are there any off-site sources of emissions or odor that may affect your proposal? If so, generally describe. [help]

#### na

c. Proposed measures to reduce or control emissions or other impacts to air, if any: [help]

na

- 3. Water [help]
- a. Surface Water:
  - 1) Is there any surface water body on or in the immediate vicinity of the site (including year-round and seasonal streams, saltwater, lakes, ponds, wetlands)? If yes, describe type and provide names. If appropriate, state what stream or river it flows into. [help]

    Fish and non-fish streams tributary to Chehalis river.

    \*\*PRAM\*\* shows the proposal is located in the Naselle Headwaters, tributary to the Naselle River.
  - 2) Will the project require any work over, in, or adjacent to (within 200 feet) the described waters? If yes, please describe and attach available plans. [help]

Yes, timber harvest yarding across and suspending yarding cables across

3) Estimate the amount of fill and dredge material that would be placed in or removed from surface water or wetlands and indicate the area of the site that would be affected. Indicate the source of fill material. [help]

none

- 4) Will the proposal require surface water withdrawals or diversions? Give general description, purpose, and approximate quantities if known. [help]
- 5) Does the proposal lie within a 100-year floodplain? If so, note location on the site plan. [help]

no

6) Does the proposal involve any discharges of waste materials to surface waters? If so, describe the type of waste and anticipated volume of discharge. [help]

no

- b. Ground Water:
  - 1) Will groundwater be withdrawn from a well for drinking water or other purposes? If so, give a general description of the well, proposed uses and approximate quantities withdrawn from the well. Will water be discharged to groundwater? Give general description, purpose, and approximate quantities if known. [help]

no

2) Describe waste material that will be discharged into the ground from septic tanks or other sources, if any (for example: Domestic sewage; industrial, containing the following chemicals. . . ; agricultural; etc.). Describe the general size of the system, the number of such systems, the number of houses to be served (if applicable), or the number of animals or humans the system(s) are expected to serve. [help]

none

C.	Water runoff (including stormwater):
	<ol> <li>Describe the source of runoff (including storm water) and method of collection and disposal, if any (include quantities, if known). Where will this water flow?</li> <li>Will this water flow into other waters? If so, describe. [help]</li> <li>na</li> </ol>
	2) Could waste materials enter ground or surface waters? If so, generally describe. [help]
	no
	<ol> <li>Does the proposal alter or otherwise affect drainage patterns in the vicinity of the site? If so, describe. [help]</li> <li>no</li> </ol>
	Proposed measures to reduce or control surface, ground, and runoff water, and drainage ttern impacts, if any: [help] standard forest practices rules
4.	Plants [help]
a.	Check the types of vegetation found on the site: [help]
	deciduous tree: alder, maple, aspen, otherXevergreen tree: fir, cedar, pine, othershrubsgrasspasturecrop or grainOrchards, vineyards or other permanent cropswet soil plants: cattail, buttercup, bullrush, skunk cabbage, otherwater plants: water lily, eelgrass, milfoil, otherother types of vegetation  What kind and amount of vegetation will be removed or altered? [help]  Timber and some understory vegetation will be removed during harvest. The even-aged harvest will be replanted with conifer species.
b.	What kind and amount of vegetation will be removed or altered? [help]  Timber and some understory vegetation will be removed during harvest. The even-aged harvest will be replanted with conifer species.
C.	List threatened and endangered species known to be on or near the site. [help]  - FPRAM Check Confirms No Conflict with  THE Plant Species. "Jet
d.	Proposed landscaping, use of native plants, or other measures to preserve or enhance vegetation on the site, if any: [help]  The even-aged harvest will be replanted with conifer species.
e.	List all noxious weeds and invasive species known to be on or near the site. [help]

none

5.	An	imals	[he	p]
----	----	-------	-----	----

a. List any birds and other animals which have been observed on or near the site or are known to be on or near the site. [help] - Marbled murrelets are within the Vicinity. - Jet

Examples include:

birds: hawk, heron, eagle, songbirds, other:

mammals: deer, bear, elk, beaver, other: fish: bass, salmon, trout, herring, shellfish, other - FPA # 2942749 is Cocated Approximately Hooidance for Marbled murrelets Applies. The proponant has a Sake Harbor Agreement. -Jet

b. List any threatened and endangered species known to be on or near the site. [help]

none

- FPRAM Check Confirms No Conflict with T+E Animals. -515

c. Is the site part of a migration route? If so, explain. [help]

no

- Washington State is considered Part of the Pacific Flyway; However, No impacts are

- Antipated as a result of this proposal. d. Proposed measures to preserve or enhance wildlife, if any: [help] none
- e. List any invasive animal species known to be on or near the site. [help] none
- 6. Energy and Natural Resources [help]

a. What kinds of energy (electric, natural gas, oil, wood stove, solar) will be used to meet the completed project's energy needs? Describe whether it will be used for heating. Diesel fuel is expected to be Consumed During Horvest and Road construction manufacturing, etc. [help] na

b. Would your project affect the potential use of solar energy by adjacent properties? If so, generally describe. [help]

na

c. What kinds of energy conservation features are included in the plans of this proposal? List other proposed measures to reduce or control energy impacts, if any: [help]

na

### 7. Environmental Health [help]

a. Are there any environmental health hazards, including exposure to toxic chemicals, risk of fire and explosion, spill, or hazardous waste, that could occur as a result of this proposal? Any Hazardous or toxic Spill that occurs, If so, describe. [help] Contamination that is Discovered

no

Reported to the Department 1) Describe any known or possible contamination at the site from present or past uses. [help]

na 2) Describe existing hazardous chemicals/conditions that might affect project development and design. This includes underground hazardous liquid and gas transmission pipelines located within the project area and in the vicinity. [help] na

3) Describe any toxic or hazardous chemicals that might be stored, used, or produced during the project's development or construction, or at any time during the operating life of the project. [help]

na

4) Describe special emergency services that might be required. [help]

none

5) Proposed measures to reduce or control environmental health hazards, if any: [help]

Na

- Spill Kits are required to be on site. - Jet

b. Noise [help]

1) What types of noise exist in the area which may affect your project (for example: traffic, equipment, operation, other)? [help]

none

2) What types and levels of noise would be created by or associated with the project on a short-term or a long-term basis (for example: traffic, construction, operation, other)? Indicate what hours noise would come from the site. [help]

Heavy logging equipment noise during daylight hours.

3) Proposed measures to reduce or control noise impacts, if any: <a>[help]</a>

none

- 8. Land and Shoreline Use [help]
- a. What is the current use of the site and adjacent properties? Will the proposal affect current land uses on nearby or adjacent properties? If so, describe. [help]

  The site is privately owned, industrial forest land.
- b. Has the project site been used as working farmlands or working forest lands? If so, describe. How much agricultural or forest land of long-term commercial significance will be converted to other uses as a result of the proposal, if any? If resource lands have not been designated, how many acres in farmland or forest land tax status will be converted to nonfarm or nonforest use? [help]

no conversions

1) Will the proposal affect or be affected by surrounding working farm or forest land normal business operations, such as oversize equipment access, the application of pesticides, tilling, and harvesting? If so, how: [help]

no

c. Describe any structures on the site. [help]

no

- d. Will any structures be demolished? If so, what? [help]
- e. What is the current zoning classification of the site? [help] industrial forest land
- f. What is the current comprehensive plan designation of the site? [help] industrial forest land
- g. If applicable, what is the current shoreline master program designation of the site? [help] **Conservancy**
- h. Has any part of the site been classified as a critical area by the city or county? If so, specify. [help] **unknown**
- i. Approximately how many people would reside or work in the completed project? [help] **none**
- j. Approximately how many people would the completed project displace? [help]
   none
- k. Proposed measures to avoid or reduce displacement impacts, if any: <a>[help]</a> <a>na</a>
- L. Proposed measures to ensure the proposal is compatible with existing and projected land uses and plans, if any: <a href="mailto:[help]">[help]</a>
  <a href="mailto:na">na</a>
- m. Proposed measures to reduce or control impacts to agricultural and forest lands of long-term commercial significance, if any: <a href="[help]">[help]</a>
  na
- 9. Housing [help]
- a. Approximately how many units would be provided, if any? Indicate whether high, middle, or low-income housing. [help]
   na

b. Approximately how many units, if any, would be eliminated? Indicate whether high, middle, or low-income housing. [help]
 na

c. Proposed measures to reduce or control housing impacts, if any: [help] na

10. Aesthetics	hel	pl	
----------------	-----	----	--

a. What is the tallest height of any proposed structure(s), not including antennas; what is the principal exterior building material(s) proposed? [help]

na

- b. What views in the immediate vicinity would be altered or obstructed? [help]
- b. Proposed measures to reduce or control aesthetic impacts, if any: [help] na
- 11. Light and Glare [help]
- a. What type of light or glare will the proposal produce? What time of day would it mainly occur? [help]

none

- b. Could light or glare from the finished project be a safety hazard or interfere with views? [help] no
- c. What existing off-site sources of light or glare may affect your proposal? [help]
- d. Proposed measures to reduce or control light and glare impacts, if any: [help] na
- 12. Recreation [help]
  - a. What designated and informal recreational opportunities are in the immediate vicinity? [help] hunting and fishing through private recreational access permits.
- b. Would the proposed project displace any existing recreational uses? If so, describe. [help] no
- Proposed measures to reduce or control impacts on recreation, including recreation opportunities to be provided by the project or applicant, if any: [help] none
- 13. Historic and cultural preservation [help]
- a. Are there any buildings, structures, or sites, located on or near the site that are over 45 years old listed in or eligible for listing in national, state, or local preservation registers? If so, - FPRAM, USGS Historical map, GLO Maps Clack Confirms No Conflict with Historical Sites specifically describe. [help]

no

b. Are there any landmarks, features, or other evidence of Indian or historic use or occupation? This may include human burials or old cemeteries. Are there any material evidence, artifacts,

or Resources. - JUT

	or areas of cultural importance on or near the site? Please list any pro	ofessional studies
	conducted at the site to identify such resources. [help]	RAM, US65 Historical Map, GLO Maps & Confirms No Contlict with nacological or Caltural 5; tes or Resources
no	no Chec	k Confirms No Contlict with
	Arch	paevlogical or Caltural sites or Resources
C	c. Describe the methods used to assess the notential impacts to cultural	l and historic resources -Jer

c. Describe the methods used to assess the potential impacts to cultural and historic resources on or near the project site. Examples include consultation with tribes and the department of archeology and historic preservation, archaeological surveys, historic maps, GIS data, etc. [help]

na

na

d. Proposed measures to avoid, minimize, or compensate for loss, changes to, and disturbance to resources. Please include plans for the above and any permits that may be required. [help] na

#### 14. Transportation [help]

- a. Identify public streets and highways serving the site or affected geographic area and describe proposed access to the existing street system. Show on site plans, if any. [help]
   na
- b. Is the site or affected geographic area currently served by public transit? If so, generally describe. If not, what is the approximate distance to the nearest transit stop? [help]
   na
- c. How many additional parking spaces would the completed project or non-project proposal have? How many would the project or proposal eliminate? [help]
   na
- d. Will the proposal require any new or improvements to existing roads, streets, pedestrian, bicycle or state transportation facilities, not including driveways? If so, generally describe (indicate whether public or private). [help]

   FPA# 2942749 indicates Z/2 Feet of Forest Road Construction. Ter
- e. Will the project or proposal use (or occur in the immediate vicinity of) water, rail, or air transportation? If so, generally describe. [help]
   na
- f. How many vehicular trips per day would be generated by the completed project or proposal? If known, indicate when peak volumes would occur and what percentage of the volume would be trucks (such as commercial and nonpassenger vehicles). What data or transportation models were used to make these estimates? [help]

g. Will the proposal interfere with, affect or be affected by the movement of agricultural and forest products on roads or streets in the area? If so, generally describe. [help]

h. Proposed measures to reduce or control transportation impacts, if any: [help]

na

### 15. Public Services [help]

- a. Would the project result in an increased need for public services (for example: fire protection, police protection, public transit, health care, schools, other)? If so, generally describe. <a href="[help]">[help]</a>
- b. Proposed measures to reduce or control direct impacts on public services, if any. [help]
- 16. Utilities [help]

a.	Circle utilities currently available at the site: [help]
	electricity, natural gas, water, refuse service, telephone, sanitary sewer, septic system
	other

#### none

b. Describe the utilities that are proposed for the project, the utility providing the service, and the general construction activities on the site or in the immediate vicinity which might be needed. [help] na

## C. Signature [help]

The above answers are true and complete to the best of my knowledge. I understand that the lead agency is relying on them to make its decision.

Signature: Matt Eriese
Name of signee Matt Friese
Position and Agency/Organization <u>Engineering</u> Specialist/ We yer haenser
Date Submitted: 8/12/2024
Reviewed Bui TI Tol Dun = 1/1/ Tol 1 Tol
Reviewed By: John Tapley - DNR Forest Practices / Jalu Tapley / Jet Date: 8/19/2024
D. supplemental shoot for nonpreject actions [bala]

D. supplemental sheet for nonproject actions [help]

- This propogalis Not a Non project Action. - Jet

(IT IS NOT NECESSARY to use this sheet for project actions)

Because these questions are very general, it may be helpful to read them in conjunction with the list of the elements of the environment.

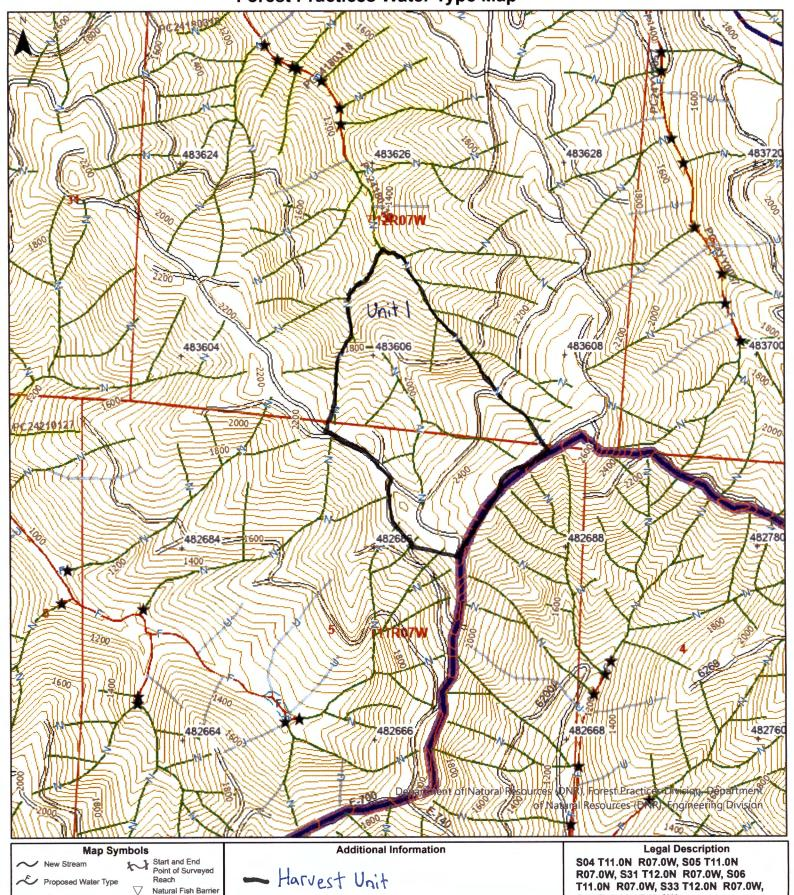
When answering these questions, be aware of the extent the proposal, or the types of activities likely to result from the proposal, would affect the item at a greater intensity or at a faster rate than if the proposal were not implemented. Respond briefly and in general terms.

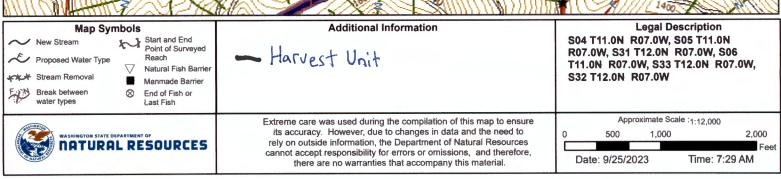
How would the proposal be likely to increase discharge to water; emissions to air; production, storage, or release of toxic or hazardous substances; or production of noise?

Proposed measures to avoid or reduce such increases are:

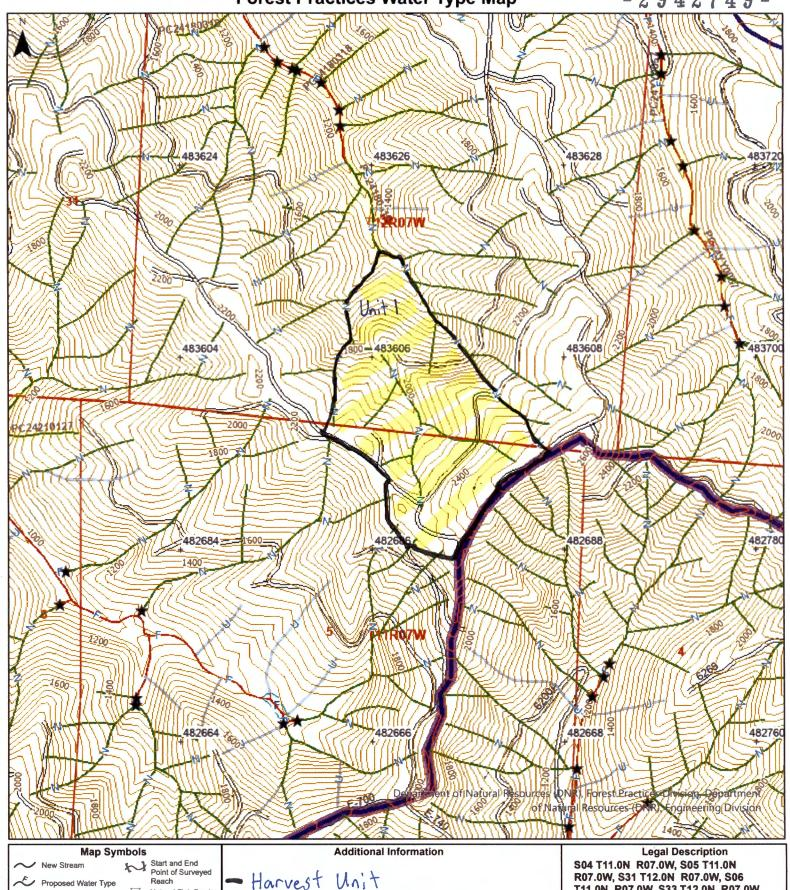
na

		₩ €
2. How would the p	proposal be likely to affect pla	ants, animals, fish, or marine life?
Proposed n	neasures to protect or conse	rve plants, animals, fish, or marine life are:
3. How would the <b>no</b>	proposal be likely to deplete	energy or natural resources?
Proposed n	neasures to protect or conse	rve energy and natural resources are:
areas designate wilderness, wild	d (or eligible or under study)	ffect environmentally sensitive areas or for governmental protection; such as parks, d or endangered species habitat, historic or farmlands?
·	neasures to protect such res	ources or to avoid or reduce impacts are:
na		
		nd and shoreline use, including whether it line uses incompatible with existing plans?
Proposed n	neasures to avoid or reduce	shoreline and land use impacts are:
How would the services and util     na		e demands on transportation or public
Proposed n	neasures to reduce or respo	nd to such demand(s) are:
	ble, whether the proposal ma r the protection of the environ	ay conflict with local, state, or federal laws or nment.





123990 HPU: County: Pacific, WA 123990 | Soda Pop E-600 FPA: Pe Ell Watershed: Setting FPA Map 32-12N-7W 0 Decimal Degrees Weyerhaeuser 46.469858 N -123.569747 W Long ~ No Sys! 1600 483608 2400 Over 30 Over 30 5 to 15 Over 30 ver 30 Under 5 15 to 30 Over 30 Over 3 ver 30 Over 30 Over 30 Over 30 15 to 30 Over 30 ver 30 Over 30 Over 3 Over 30 Notify Engineer if survey corner is disturbed Culvert Domestic/Municipal Water Line **Engineered Roads** Acres UPPF Comments Overhead Utility ■ ■ : New Construction 69.4  $\otimes$ Underground Utility Net Harvestable M - MMaintenance Undefined Utility Activity Map L R - Reconstruction **Harvest Method** Road Acres Rock Pit L Loggers Choice Cable ( t Tail Tree Ground / Thinning Timbered R/W Harvestable Forested Wetland X - X Abandon (5) Spoil Area Existing R/W RMZ **Existing Roads** Wildlife Tree Unstable Street/Highway New R/W **(A)** WTA, LTA, RLA 400 Feet 200 Paved СМΖ Bridge VVMZ V Z Non-Forest Gravel 1 inch = 500 feet DNR Tic AUID: 100767892 Creator: FRIESEM Wetland Type A or B
Other -\_- Undriveable Org: 121 Yarding Direction Printed 12/29/2023





Stream Removal

Natural Fish Barrier

Manmade Barrier

- Harvest Unit

Area reviewed for unstable slopes

R07.0W, S31 T12.0N R07.0W, S06 T11.0N R07.0W, S33 T12.0N R07.0W, S32 T12.0N R07.0W

Extreme care was used during the compilation of this map to ensure its accuracy. However, due to changes in data and the need to rely on outside information, the Department of Natural Resources cannot accept responsibility for errors or omissions, and therefore, there are no warranties that accompany this material.

Approximate Scale :1:12,000

1,000

Date: 9/25/2023

Time: 7:29 AM

2,000

County: Pacific, WA Watershed:

123990 | Soda Pop E-600 Pe Ell **Setting FPA Map** 32-12N-7W



HPU: 123990

FPA:

-2942749-

0 Decimal Degrees Weyerhaeuser

