

Board of Natural Resources

Product Sales & Leasing Division

Product Sales Program June 4, 2024





dnr.wa.gov

Agenda

- May 2024 Results
- Fiscal Year 2024 Update
- Fiscal Year 2025 Preview
- Current Proposed Sales (Action Item)



May 2024 Results

SALES OFFERED

4 sales
11.8 mmbf
\$1.7 million
\$148/mbf

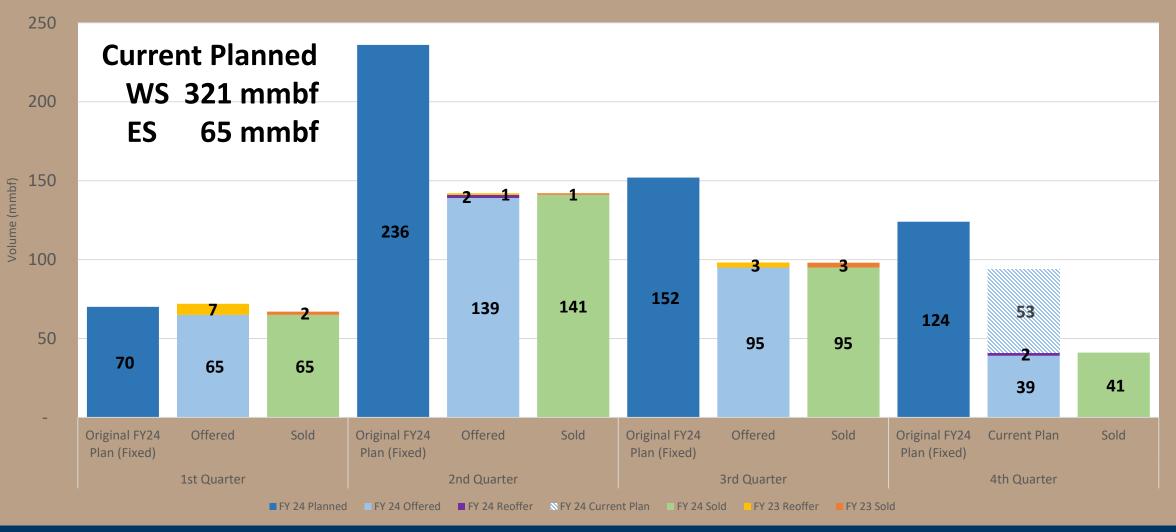
SALES SOLD

4 sales
11.8 mmbf
\$2.7 million
\$231/mbf
Avg Bids: 2.25



Fiscal Year 2024 Update

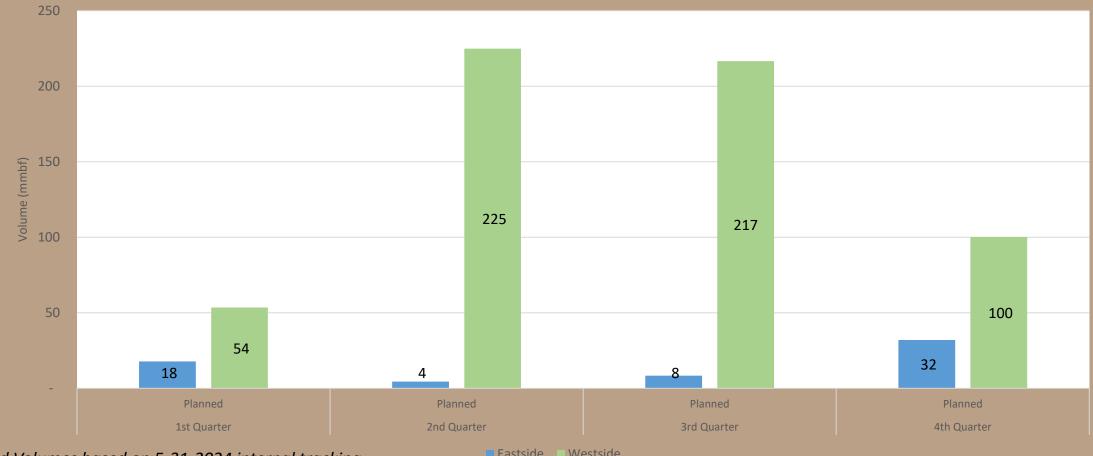
DNR FY 24 Timber Sales





Looking ahead to FY 2025

FY 2025 Outlook



Planned Volumes based on 5-31-2024 internal tracking

Eastside Westside



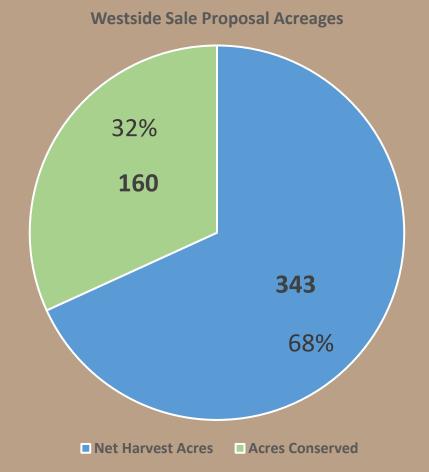
Current Proposed Sales

Total Proposal

5 sales
20.1 mmbf
\$6.7 million
\$335/mbf

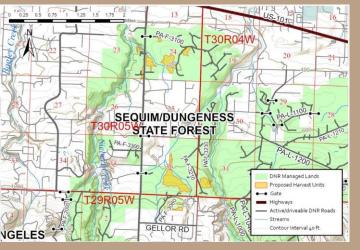


Current Proposed Sales



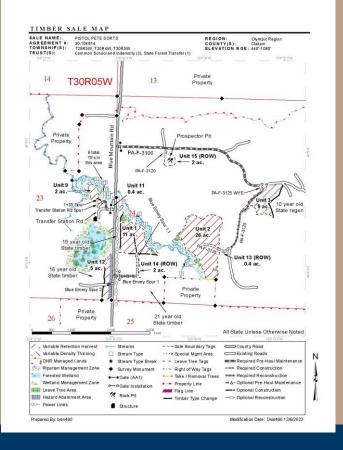


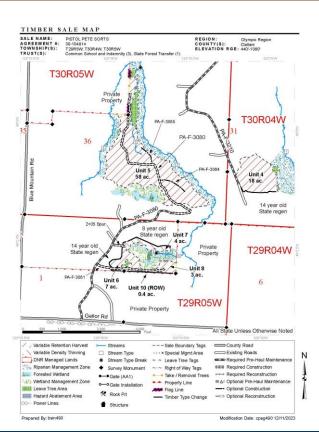
Pistol Pete Sorts TIMBER SALE 30-104814



Conservation Facts

Original planned area: **240 acres** Sustainable Forestry Initiative Final harvest area: **149 acres** Conserved area: **91 acres** Percent contributed to Long-term forest cover: **38%**





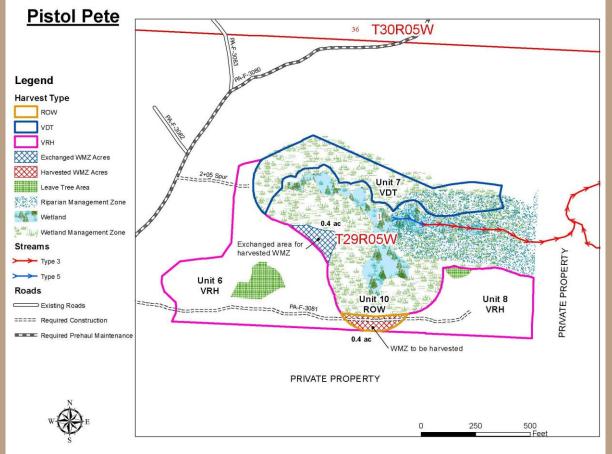
Certifications



Pistol Pete Sorts TIMBER SALE 30-104814

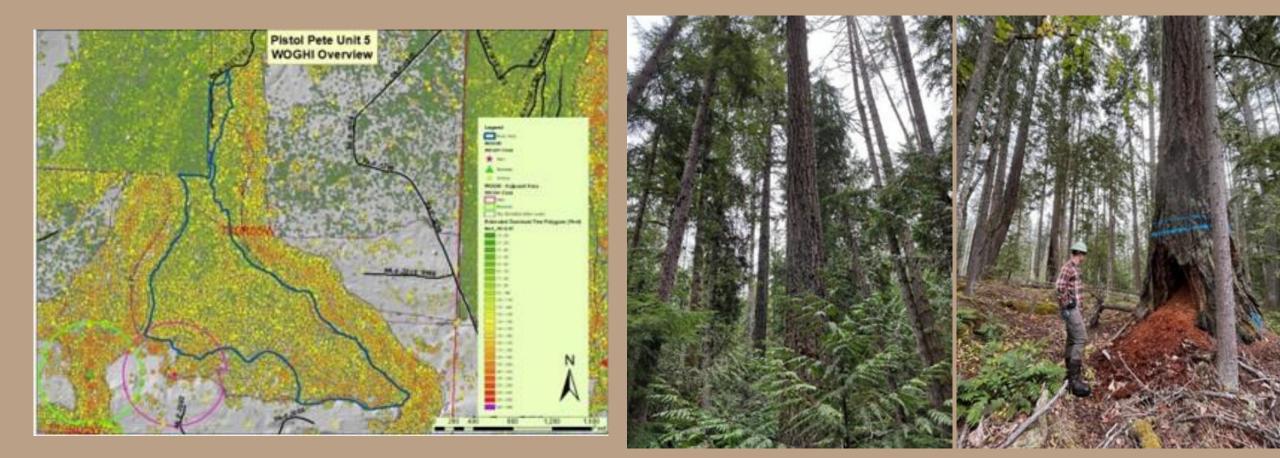
Notable Protected Features:

- FP rule-identified landforms/potentially unstable slopes
- Riparian and wetlands & management zones
- Remnant old growth identified and protected





Pistol Pete Sorts TIMBER SALE 30-104814





Stilly Revisited TIMBER SALE 30-093860

Conservation Facts


Original planned area: **200 acres** Final harvest area: **152 acres** Conserved area: **48 acres** Percent contributed to Long-term forest cover: **24%**



TIMBER SALE MAP SALE NAME: AGREEMENT #: STILLY REVISITED REGION: Northwest Regio 30-093860 COUNTY(S): Snohomish ELEVATION RGE: 680-1960 TOWNSHIP(S): T32R6E Agricultural School (4), State Forest Purchase (2), State Forest Transfer (1), Common School (3) TRUST(S): Skagit 33 Non-Tagged ROW Init Private Harvest Area 152 Net Acres Aproximately Unit 1: 10.7 Unit 2: 14.5 Unit 3: 0.9 Unit 4: 0.4 Unit 5: 30.1 Unit 6: 92.1 ROW: 3.4 All State Unless Otherwise Noted / / Variable Retention Harvest Stream Type 4 Required Pre-Haul Maintenance ~~ Sale Boundary Tags Stream Type 5 ==== Required Construction No Entry * Stream Break HI-Required Reconstruction Leave Tree Area Survey Monument DNR Managed Lands Rock Pit (1) Riparian Mgt Zone - Streams Existing Roads Prepared By: bvos490 Modification Date: bvos490 3/21/2024

Certifications

Sustainable Forestry Initiative





Stilly Revisited TIMBER SALE 30-093860

Notable Protected Features:

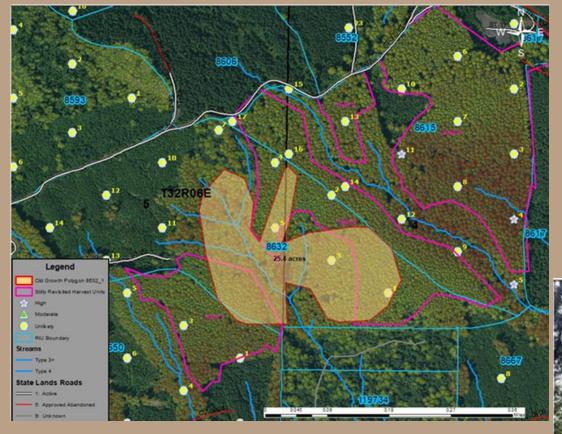
- FP rule-identified landforms
- Riparian management zones
- Remnant old growth identified and protected
- **Expert & Tribal Partner Review:**
- Licensed Engineering Geologist Evaluation
- On-site evaluation by Timber, Fish, and Wildlife Cooperators: WDFW, ECY, representatives from the Stillaguamish and Tulalip Tribes








Stilly Revisited TIMBER SALE 30-093860







Lickety Split Sorts TIMBER SALE 30-106665

Conservation Facts

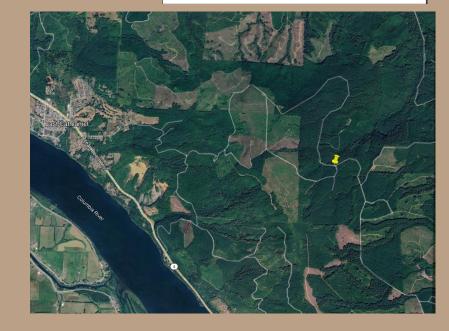
Original planned area: **63 acres** Final harvest area: **42 acres** Conserved area: **21 acres** Percent contributed to Long-term forest cover: **33%**

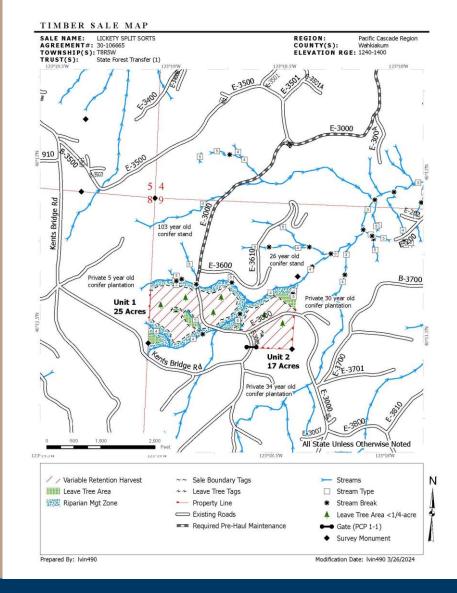
Certifications Sustainable Forestry Initiative

Notable Protected Features:

- Streams & associated riparian management zones
- FP rule-identified landforms









Lickety Split Sorts TIMBER SALE 30-106665



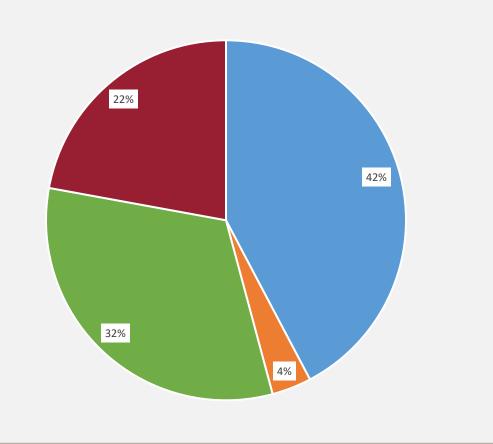
Trust 01 - Wahkiakum County**		
Taxing District	Total to Fund	
Wahkiakum County	\$479,051.92	
Totals:	\$479,051.92	

Species	Stock Type	Trees Per Acre
Grand Fir	P+1	50
Douglas Fir	1+1	300
Western Redcedar	P+1	50



Appraised Revenue % by Trust

- 01=State Forest Board Transfer
- O2=State Forest Board Purchase
- 03=Common School & Indemnity
- 04=Agricultural School



Recommend all sales be approved for auction



