United States Department of the Interior National Park Service

# **National Register of Historic Places Registration Form**

This form is for use in nominating or requesting determinations for individual properties and districts. See instructions in National Register Bulletin, *How to Complete the National Register of Historic Places Registration Form.* If any item does not apply to the property being documented, enter "N/A" for "not applicable." For functions, architectural classification, materials, and areas of significance, enter only categories and subcategories from the instructions. Place additional certification comments, entries, and narrative items on continuation sheets if needed (NPS Form 10-900a).

1. Name of Property		
historic name McLean, Edward and Anne, H	House	
other names/site number		
Name of Multiple Property Listing N/A		
(Enter "N/A" if property is not part of a multiple property li	isting)	_
2. Location		
street & number _5350 River Street		not for publication
city or town West Linn		vicinity
state Oregon code OR	county Clackamas code 005	 zip code _97068
3. State/Federal Agency Certification		
As the designated authority under the Natio	anal Historic Preservation Act as amended	
As the designated authority under the Natio  I hereby certify that this _X_ nomination	nal Historic Preservation Act, as amended, _ request for determination of eligibility meets the	ne documentation standards
	gister of Historic Places and meets the procedu	
	does not meet the National Register Criteria. I revel(s) of significance: national stat	
Applicable National Register Criteria: X	A B _X C D	
Signature of certifying official/Title: Deputy State Histor	ric Preservation Officer Date	
Oregon State Historic Preservation Office		
State or Federal agency/bureau or Tribal Government		
In my opinion, the property meets does not m	eet the National Register criteria.	
Signature of commenting official	Date	
3	24.5	
Title	State or Federal agency/bureau or Tribal Gover	nment
4. National Park Service Certification		
I hereby certify that this property is:		
and the Maria of Eq. (1)		and Devictor
entered in the National Register	determined eligible for the Natio	-
determined not eligible for the National Regist	ter removed from the National Regi	ster
other (explain:)		
Signature of the Keeper	Date of Action	

McLean, Edward and Anne, House  Name of Property		Clackamas Co., OR County and State		
5. Classification				
Ownership of Property (Check as many boxes as apply.)	Category of Property (Check only one box.)	Number of Res (Do not include prev	ources within Project iously listed resources	operty in the count.)
private public - Local public - State public - Federal	x building(s) district site structure object	Contributing  1  1	Noncontributin  1  1  2	buildings site structure object Total
Number of contributing resolution in the National Registe				
N/A				
6. Function or Use				
Historic Functions (Enter categories from instructions.)		Current Function (Enter categories from		
DOMESTIC/single dwelling		RECREATION 8	& CULTURE	
		LANDSCAPE/pa	ark	
7. Description				
Architectural Classification (Enter categories from instructions.)		<b>Materials</b> (Enter categories fro	om instructions.)	
LATE 19th and 20th CENTURY	REVIVALS/	foundation: <u>C</u>	ONCRETE	
Colonial Revival		walls: WOOD/	weatherboard	
		roof: ASPHAI	LT	

(Expires 5/31/2025)

McLean, Edward and Anne, House

Name of Property

Clackamas Co., OR
County and State

#### **Narrative Description**

(Describe the historic and current physical appearance and condition of the property. Describe contributing and noncontributing resources if applicable. Begin with **a summary paragraph** that briefly describes the general characteristics of the property, such as its location, type, style, method of construction, setting, size, and significant features. Indicate whether the property has historic integrity).

#### **Summary Paragraph**

The Edward and Anne McLean House in West Linn, Oregon is located at 5350 River Street, directly facing the Willamette River in the Bolton neighborhood. It is a 2.5-story wood-framed building of 4,111 square feet, with poured concrete foundation and lapped horizontal siding. 1 The house exhibits a modified Colonial Revival style, completed in 1927.2 The house was built and designed by the Henderson-Bankus Co. The property was originally 4 acres in size, but after construction of the Interstate 205 (I-205) bridge in 1970, the property became part of a larger city-owned park. The McLean House, listed on the City of West Linn historic inventory, has been well maintained and managed, and retains excellent integrity to convey its significance under both Criteria A and C. Just under 2.5 acres of property surrounding the house is included in the nomination, reflecting the areas that were once the McLeans' gardens, lawns, and other landscapes and that still possess numerous mature trees and flowering shrubs. The house and its surrounding landscape are both contributing, but a small shed and gazebo are both relatively recent additions and therefore noncontributing.<sup>3</sup> Exterior character-defining features include the house's overall symmetrical side-gabled form, with symmetrical smaller side volumes; original wood multipane windows, mostly double-hung as well as a few casement in operation; and multipane doors, some with 15 panes and others with four panes plus three lower wood panels. The entry portico with its pilasters and columns, and the rolled roof details are also character-defining. At interior, character-defining features include the overall layout of the interior as a series of defined spaces or rooms, with communal spaces at ground level and private spaces above; the primary stair with its railing and balustrade; the oak floor and hexagonal tile floors in bathrooms; the walnut baseboards, trim and moldings; built-in bookcases and cabinets with glass fronts; and the living room fireplace, with classical pilasters on either side of the hearth opening supporting an entablature and glazed tile surround.

## **Narrative Description**

#### Setting

The building is situated facing southeast towards the Willamette River, accessed from the south end of River Street in the Bolton neighborhood of West Linn (see Figures 1 and 2). The site slopes down from north to south and from north to southeast, with a slight slope along the north and an increased slope along the west property line where the adjacent properties are higher. The McLean house and its immediate yard areas in front and back form a terrace, with the grade dropping again towards the Willamette River. The river view is dominated by the I-205 bridge overhead, and a tangle of trees, blackberries, and climbing vines along the riverbank. Oregon City is just across the river, visible past massive concrete bridge columns and the vegetation.

## Plantings and Grounds

An asphalt parking lot is located near the street north of the house with striped spaces for about 20 cars. Just west of the parking lot is a rose garden, believed to be in the same place originally established by Anne McLean. There are two small (modern) noncontributing outbuildings: a gabled shed with horizontal lap siding sits adjacent to the parking area, and a gazebo is located in the northwest corner of the site. There are quite a few immense trees as well as other mature plantings such as rhododendrons,

<sup>&</sup>lt;sup>1</sup> House area from Clackamas County tax assessor's website, "cmap," accessed July 23, 2024.

<sup>&</sup>lt;sup>2</sup> "\$18,000 Home of Dr. E. H. MacLean [sic] Nearly Finished," Oregon Journal, October 2, 1927, 34.

<sup>&</sup>lt;sup>3</sup> Both of these structures shown as noncontributing on the Sitr Plan, Figure 4.

(Expires 5/31/2025)

## McLean, Edward and Anne, House

Name of Property

Clackamas Co., OR

County and State

Japanese and Vine Maples, and other flowering shrubs surrounding the house. The largest is a giant Coastal Redwood (Sequoia, photo 0006). A large Bay Laurel tree (Laurus Nobilis) sits behind the house with a picnic bench underneath it. Near the north edge of the property is a Black Locust (Robinia pseudoaccacia). A Dawn Redwood sapling was planted in 2016 on the property. The trees, both deciduous and evergreen, shade the majority of the property, which also has grassy lawn areas in front and back, gravel and concrete paths, a concrete patio area, and a flagpole in front. Brick entry steps, which are original to the house, and a brick patio in front of the house, along with pathways extending along the front of the house, form the entry sequence to the formal front door.

#### **Exterior**

Using the conventions of the original drawings the front façade, technically facing southeast, will be called "east" while the northwest side, at the rear of the house will be referred to as "west" and so on (see Figure 9, for instance, labeled "rear," South, and North elevations).

The house's Colonial Revival style is shown in exterior design features such as the overall simple and symmetrical side-gabled form, with symmetrical smaller side volumes; the expression of the primary entry as a central, ground-level opening without a large porch but with Doric columns and pilasters; multi-pane wood windows, and the classically-inspired pilaster trim at windows in the solarium (sunroom). One atypical stylistic feature of the house is its rolled-edge roof, or imitation thatched roof. This type of roof is usually an English Cottage or Tudor Revival style feature. These period revival styles were immensely popular in the larger Portland region in the 1920s into the early 1930s, and the use of this English influence strongly reflects the house's period of construction. The roof design features edges that are rolled over hidden gutters with boxed eaves. The house, wrapped in wide lapped wood horizontal siding with beveled corners, has a red-brick chimney at the south end of the central gabled volume. Concrete is visible at the base of the house only at the rear (west) elevation.

#### East

The primary entry is modestly sized and occurs at the center of the house. The door itself is unpainted wood with 15 inset glass panes, and has a five-pane transom window as well as five-pane sidelights on either side. Pilasters and Doric columns support a small, flat-roofed portico over the brick front stoop. In the same wall area on either side of the front entry are two matching painted tripartite window groupings consisting of a large central wood double-hung window, with 8/8 divided lights; and narrow matching 4/4 double-hung wood windows at sides. There are five matching 6/6 double-hung windows with shutters at the second story (photo 0001).

The two projecting volumes framing the central entry volume have a lower roof edge, without upper-level wall area visible at the east. The windows in these side volumes are slightly different; to the north at the garage, a pair of multipane casement windows faces east, each one with twelve lights. At the other end, at the sunroom, there is a 15-pane wood and glass door (painted) with two columns of 5-pane sidelights separated by a Doric pilaster molding on each side, and a 7-pane transom over the top.

#### North

The north façade has a central wood overhead garage door detailed to look like four folding panels, each with multipane glass lights at the top and three inset panels below (photo 0002). Above the garage are a pair of 6/6 double-hung windows. At the north side of the primary house volume, a pair of 6/6 double-hung windows is at second floor and a pair of 3/1 double-hung wood windows is at the attic level. The ground floor has a single 8/8 wood double-hung window, and in the flat-roofed one-story dining nook volume that projects towards the back of the property, a pair of 6/6 double-hung wood windows.

(Expires 5/31/2025)

## McLean, Edward and Anne, House

Name of Property

Clackamas Co., OR

County and State

#### West

The rear façade of the house is less symmetrical, with an additional projecting single-story volume (dining nook) at one corner. There are also shed dormers on both side volumes of the house which do not exactly match. Starting at the garage volume on the north, there are two small wood doors at the ground floor, each with four glass panes above three inset wood panels. The more southerly door is accessed by a few concrete steps and a small stoop (photo 0003). Above this door is a shed-roofed wall dormer with a double-hung 3/3 wood window. At the two-story volume, starting from the north the ground-level fenestration pattern facing west is a pair of 6/6 double-hung wood windows in the projecting dining nook volume, with a single door next to it covered by the overhang of the flat roof. The door has four lights over three inset wood panels. There are two 4/4 double-hung windows with higher sills, then a tripartite grouping of a large central wood double-hung window, with 8/8 divided lights and narrow matching 4/4 double-hung wood windows at sides. At the second story is a 15-pane, single-leaf wood door leading out to the porch, which has a painted steel vertical railing at three sides. South of the door is a 6/6 wood double-hung window, a 3/3 wood double-hung window with higher sill, and a band of three 12-pane wood casement windows (photo 0004). There are three basement-level windows as well, each with a concrete well surrounding it. These windows are wood multipane windows, probably hoppers in operation.

Finally, at the sunroom volume at the south end, the ground level fenestration matches that at the front of the sunroom, with a multipane door and two 5-pane columns of sidelights. A shed-roofed wall dormer projects centrally from the roof slope, with a pair of 2/2 double-hung wood windows in the second-story wall above the sunroom

#### South

At the taller volume of the house, the ground floor opening is a pair of 15-pane wood doors. Above it at the second floor there are two 12-pane casement windows. A single 3/1 double-hung window is located at the attic level behind the chimney (photo 0005). Further back, at the south wall of the projecting one-story dining nook, the window matches the other openings, with a pair of 6/6 windows. Finally, moving to the south wall of the end sunroom volume, the wall features a single large opening of fixed wood windows. There are four 8-pane windows and, at either end, a single column of four panes separated from another single column of four by a doric pilaster. Transoms run across the top, matching the width of each column below. At the second story, there is a group of four 4/4 double-hung windows.

#### Interior

#### Ground Level

One enters the house from the front (east) into a central wallpapered vestibule (photo 0007). Double-door openings to rooms on the right and left have matching pairs of multipane glass and wood doors. Mediumtone varnished wood trim is relatively plain and narrow, and includes baseboard and a narrow picture molding trim at the top of the wall beneath the coved ceilings. The floor is polished oak. All doors, window sills, trim and moldings are of native black walnut.<sup>4</sup> On the right (north) is a formal dining room, approximately 14' by 14' in footprint, with a built-in corner cupboard with multipane arched glass front (photo 0008). The white-painted wood trim in the dining room divides the walls into wallpapered panels.

Moving left (south) from the entry vestibule is a living room, which is about the same width as the dining room but extends all the way to the back of the house, which features a pair of doors as well as a large multipane window grouping looking out to the back yard. A cast-iron radiator sits against the back wall. Walls are painted, and there are sconce fixtures above the fireplace and at the opposite wall. A small plain glass pendant fixture hangs from the coved ceiling.

<sup>&</sup>lt;sup>4</sup> Leesa Gratreak/HDR, "McLean House," Section 106 Documentation Form, 2016, 15.

(Expires 5/31/2025)

#### McLean, Edward and Anne, House

Name of Property

Clackamas Co., OR

County and State

The wood fireplace mantelpiece illustrates the Colonial Revival style, with pairs of Classical pilasters on either side of the hearth opening supporting an entablature (photo 0010). Though the surround is glazed tile rather than marble, showing a bit of Craftsman-style influence, the wood paneling above the surround is a strong Colonial style element.<sup>5</sup>

Continuing to the south, the sunroom enjoys almost full-wall windows on three sides as well as built-in bookcases with leaded glass panes in the door fronts. Walls have wallpaper finish and the ceiling is not coved; further, the woodwork is all painted in this room. A small pendant lantern fixture hangs from the ceiling, and sconce lights with small lampshades are affixed to the walls.

Moving back to the entry hall and then to the west, back past the stair and another cast-iron radiator, one passes through a small hallway with a closet on the north, and then into a larger vestibule space, with black and white checkerboard linoleum on the floor, where on the south there is a half-bathroom and a door leading to the basement stair. In the back wall of the house is a window and door to the backyard. To the north, one moves into the kitchen. The kitchen has white-painted woodwork and colorful walls and features an arched wall opening to the dining nook, projecting out from the back plane of the house with windows on three sides. The arched opening is partly filled with a built-in kitchen counter island with a half-round shape in footprint (photo 0009). Countertops are a red formica-type material with metal edges. Appliances are predominantly white, with white upper cupboards. The breakfast room has a coved ceiling, but the kitchen does not. A pendant fixture hangs in the breakfast room, and a pair of fixtures with glass shades hangs from the kitchen ceiling. A door in the east wall of the kitchen leads back to the dining room.

A hallway to the north just before the dining room door has a stair straight ahead, leading up to the room above the garage. On the left (west) is the door leading to the outside stoop, and to the right (east) is the door to the garage. The garage itself is currently used for storage. It has unpainted wood walls, and appears to have wood stud construction with sheathing, but no insulation.

#### Second Floor

The stair extends from the entry vestibule in a straight run up to the wallpapered upper hall on the second floor (photo 0007). It is an excellent example of a Colonial Revival style stair, with a hardwood railing and turned balusters that are set in a curve at the bottom.<sup>6</sup> As is all the wood trim at the second floor, the upper balustrade is painted white.

There are four bedrooms and two bathrooms located in the central volume of the house. Bedroom No. 1, to the south at the top of the stair, is the smallest room, with sailing ships wallpaper (photo 0011). A bathroom with hexagonal floor tile is located just at the top of the stair, and Bedroom No. 2, with a door leading out to its own balcony, is to the north (photo 0012). Bedroom No. 3 is located above the dining room and has another door leading to the separate apartment above the garage, noted in the original drawings as the maid's room. The "maid's" bathroom, like the bathroom at the back of the house, has hexagonal floor tile with a simple border pattern and a built-in tub. The primary apartment room has a cast-iron radiator, a sink, counters and cabinets, a refrigerator, and an oven (photo 0014). The door leading to the stair is in one corner.

Moving back through Bedroom No. 3 and into the hallway, Bedroom No. 4, the "master" bedroom, is located above the living room and has rose-printed wallpaper (photo 0012). It is the largest bedroom and has windows facing the front yard and the Willamette River. The master bathroom, located just above the ground floor entry vestibule, still has its original curving shower wall and hexagonal floor tile.

<sup>&</sup>lt;sup>5</sup> William J. Hawkins III and William F. Willingham, *Classic Houses of Portland, Oregon, 1850-1950.* (Portland, OR: Timber Press, 1999), 250-251 and 432-433.

<sup>&</sup>lt;sup>6</sup> Hawkins and Willingham, 250-251.

(Expires 5/31/2025)

#### McLean, Edward and Anne, House

Name of Property

Clackamas Co., OR

County and State

Finally, Dr. McLean's study (noted as the library on original plan, Figure 6) is the largest room of all on the private second level of the house. It is accessed from Bedroom No. 4 and is located above the sunroom. This room features a fireplace with a tile-edged opening in an angled wall and built-in glass-fronted cabinets (photo 0013).

#### Attic/ Third Floor

A doorway in the hall leads to the stair ascending to the attic level. The stairwell extends up to the underside of the roof plane and features two hopper windows, both wood three-pane windows that open for cross-ventilation (photo 0015). At the north wall of the stairwell is a simple wood ladder which leads up to a roof hatch. The room at the north side of the stair is carpeted and is in use as an office and storage space for documents. At the south side of the stairwell, a room with a single 3/1 window is currently in use as an office and storage space for Friends of the McLean House, an organization that is in process of dissolving. A third door at the top of the stair leads to a storage space under the eaves.

#### Basement

The basement is accessed from a doorway at the back of the primary stair, leading down to a partial basement consisting of one large room; the sunroom and garage volumes do not have a basement level. Walls and floor are concrete, and there are 8" by 8" posts supporting two beams which run east-west. There are wood shelves and three fixed wood windows on the west side.

#### **Alterations**

- At the south elevation, a small attic-level window was put in to the left of the brick chimney. This work was probably done c.1934 when two bedrooms were finished on the third (attic) level.<sup>7</sup>
- On the west (rear) elevation, an existing second-floor balcony on top of the dining nook was enlarged towards the south, creating a cover over the back door stoop. This alteration also took place relatively early, probably in 1930s or 1940s.<sup>8</sup>
- The house's kitchen was remodeled in about 1952.<sup>9</sup>
- The fireplace surround in Dr. McLean's study was probably remodeled before the 1960s, with an
  original surround including two round columns and a mantelpiece (as shown in the second floor
  plan of 1927) removed.<sup>10</sup>
- The Abernathy (I-205) bridge was constructed in 1969-1970. This was when the property lost most of its river frontage and the pony barn and tennis courts were demolished.<sup>11</sup>
- The garage door on the north elevation was replaced with a modern garage door of a similar design to the original folding doors in approximately 1980.<sup>12</sup>
- Also at this time, the Friends of McLean House added exterior storm windows throughout the house.<sup>13</sup>
- The brick patio and paths were added at the front of the house in the early 1980s, as well as metal railings added at the front steps, and the asphalted parking lot constructed. 14

<sup>&</sup>lt;sup>7</sup> Frank C. Allen and G. W. Warner, "Edward H. McLean House," unfinished draft nomination to the National Register of Historic Places, c. 1979. The attic was initially an unfinished space, according to Judy Nelson, "McLean House History- just a start," email to Roger Shepherd, May 23, 2002.

<sup>&</sup>lt;sup>8</sup> Allen and Warner, Section 7.

<sup>&</sup>lt;sup>9</sup> Ibid.

<sup>&</sup>lt;sup>10</sup> There is no information about the changes to the fireplace, if any (note that occasionally what is built differs from architectural drawings so it is not known if the surround was built as shown in Figure 6, second floor plan).

<sup>&</sup>lt;sup>11</sup> Gratreak, 15.

<sup>&</sup>lt;sup>12</sup> Gratreak, 16.

<sup>&</sup>lt;sup>13</sup> Ibid.

<sup>&</sup>lt;sup>14</sup> Gratreak. 2.

United States Department of the Interior	
National Park Service / National Register of Historic Places R	egistration Form
NPS Form 10-900	OMB No. 1024-0018

## McLean, Edward and Anne, House

Name of Property

Clackamas Co., OR

County and State

- In 1982 or 1983, a small gabled shed (noncontributing) was constructed on the property by the Friends of the McLean House. 15
- The apartment over the garage was remodeled, with a more substantial kitchen and appliances, probably in the 1990s. 16
- The gazebo (noncontributing) dates from 2006.<sup>17</sup>

## Integrity

Overall, the Edward and Anne McLean House retains excellent historic integrity to convey its significance both as a well-designed local architectural example of eclectic Colonial Revival style in the Portland region, and as the sole resource with sufficient integrity to be associated with the development of the PACC, the first local health care organization designed to serve millworkers and their families in West Linn and Oregon City. The exterior and interior of the house both retain almost unchanged design and materials, but for the few minor alterations listed above. The larger change, as discussed further below, is the addition of the I-205 bridge (1969-1970), which impacts the setting and feeling of the house in relationship to its site. Even this change, however, is mitigated by the retention of the plantings and lawn surrounding the house as well as by the specific design of the house, which is not oriented towards the river views at all but rather functions as a series of rather intimate, self-contained rooms.

As described by the National Park Service, historic integrity is the composite of seven qualities; location, design, setting, materials, workmanship, feeling, and association.

The McLean House is in its original *location* and has been changed very little from its original 1920s design. It retains most of its original materials and workmanship throughout the house, even at the interior. It is particularly noteworthy that the house retains all of its original wood multipane windows, a feature that has all too often been replaced in similar vintage houses.

The setting and feeling of the property have been affected by the construction of I-205. The house's setting is probably the most altered quality; the house was built on riverfront property with views towards the Willamette River and Oregon City. It does still have some of those views, but the immense highway above and the concrete pillars supporting the bridge impede views and create a shadow. The house is still surrounded by a carefully tended yard and landscape environment, so the setting may be judged fair in comparison to its original setting. The overall feeling of the house is also affected by the nearby bridge impacting its views, but within the house those views were not necessarily emphasized though the window placement or design. The house has a somewhat insular quality in its design that perfectly reflects the time period and the aesthetic of rooms as a series of defined spaces. Though the Colonial Revival style does provide a degree of formality to the overall design, the English-inspired roof and the less symmetrical rear façade and the yards and informal plantings provide a gracious, but domestic-scale feeling. The construction of the I-205 bridge therefore has less of an impact on the house than it might on another house of a grander scale, or a more "open" expression in its architecture.

The association the house has with Dr. McLean and the McLean family is still strong. Despite the community uses that have been ongoing at the property since the 1980s, the house feels quite residential, in keeping with the surrounding properties tucked into the wooded hillsides overlooking the river. The time period of the house's construction is also very evident in its features and design. The second floor study, for example, with angled fireplace and built-in cabinetry, where Dr. McLean often spent evenings, is changed very little from the room's original design. The house also maintains its

8

<sup>&</sup>lt;sup>15</sup> Minutes of the West Linn City Council, April 13, 1983.

<sup>&</sup>lt;sup>16</sup> Visual inspection by the preparer.

<sup>&</sup>lt;sup>17</sup> Gratreak, 16.

United States Department of the Interior	
National Park Service / National Register of Histo	oric Places Registration Form
NPS Form 10-900	OMB No. 1024-0018

## McLean, Edward and Anne, House

Name of Property

Clackamas Co., OR

County and State

association with the Colonial Revival style, as an excellent local example of the architectural trends of 1920s West Linn and Oregon City, as illustrated through its symmetrical form, its multi-pane windows in regularly-sized openings, its rolled roof details, and its single-story entry expression.

## **Conclusion and Character-Defining Features**

Specifically, its character-defining features at the exterior include:

- The house's overall symmetrical side-gabled form, with symmetrical smaller side volumes,
- Original, mostly double-hung multipane windows,
- Original doors, including wood 15-pane single or double doors as well as wood single doors with four-pane glass at top and three panels below,
- Rolled roof edge details, and
- Entry portico with pilasters and Doric columns.

At the interior, character-defining features include:

- The overall layout of the interior as a series of defined spaces or rooms, with communal spaces at ground level and private spaces above,
- Primary Colonial Revival-style stair, including balustrade and railing,
- Oak flooring and hexagonal tile flooring in bathrooms,
- Living room fireplace, with classical pilasters on either side of the hearth opening supporting an entablature and glazed tile surround,
- Walnut picture rail trim with coved ceilings at the (original) entry vestibule, dining room, living room, and breakfast room, and walnut baseboards and door trim throughout the house, and
- Built-in glass-fronted cabinets /shelves in the dining room, the sunroom, and Dr. McLean's study.

As of early 2024, there is a major ongoing construction project by the Oregon Department of Transportation underway to widen the I-205 bridge. The project is responsible for numerous cranes on the waterfront, construction vehicles, and noise. The McLean House has temporarily been closed to the public as a result, as the project "makes it impossible to continue normal operations at the facility at this time." However, the public ownership of the Edward and Anne McLean House and property provides an opportunity for people to interact with and be inside a very intact late 1920s house, especially valuable as Dr. McLean played a strong part in local history by developing one of the first prepaid group medical practices for the local millworkers and their families. The historic resource is planned to continue in its role of illustrating and explaining the community's local history.

9

<sup>&</sup>lt;sup>18</sup> Online City website: https://westlinnoregon.gov/parksrec/mclean-house-and-park

within the past 50 years.

(Expires 5/31/2025)

## McLean, Edward and Anne, House Clackamas Co., OR Name of Property County and State 8. Statement of Significance **Applicable National Register Criteria** Areas of Significance (Mark "x" in one or more boxes for the criteria qualifying the property (Enter categories from instructions.) for National Register listing.) HEALTH/MEDICINE Property is associated with events that have made a Χ significant contribution to the broad patterns of our **ARCHITECTURE** В Property is associated with the lives of persons significant in our past. Property embodies the distinctive characteristics of a type, period, or method of construction or represents the work of a master, or possesses high **Period of Significance** artistic values, or represents a significant and distinguishable entity whose components lack 1927 individual distinction. 1932-1938 Property has yielded, or is likely to yield, information important in prehistory or history. Significant Dates 1938, launch of the Physicians' Association of Clackamas County (PACC) **Criteria Considerations** (Mark "x" in all the boxes that apply.) Significant Person Property is: (Complete only if Criterion B is marked above.) N/A Owned by a religious institution or used for religious purposes. removed from its original location. Cultural Affiliation (if applicable) N/A a birthplace or grave. D a cemetery. Architect/Builder a reconstructed building, object, or structure. Henderson-Bankus Company a commemorative property. less than 50 years old or achieving significance

(Expires 5/31/2025)

McLean, Edward and Anne, House

Name of Property

Clackamas Co., OR

County and State

## Period of Significance (justification)

There are two periods of significance for this property. The period of significance under Criterion C is the date of the house's completion, 1927. The period of significance under Criterion A begins in 1932, when Dr. McLean and other doctors began to form an association of doctors, and culminates in 1938 when the Physicians Association of Clackamas County was started.

Criteria Considerations (explanation, if necessary)

N/A

**Statement of Significance Summary Paragraph** (Provide a summary paragraph that includes level of significance, applicable criteria, justification for the period of significance, and any applicable criteria considerations).

The Edward and Anne McLean House is locally significant under Criterion A in the area of Health and Medicine as the only building in West Linn associated with the development of the Physicians' Association of Clackamas County, a very early prepaid health care organization which was designed to serve the millworkers and their families in Clackamas County, especially West Linn and Oregon City where the largest pulp and paper mills operated. The property is associated with this event as the location of Dr. McLean's home office, where he began to examine how to offer affordable health care to local millworkers during the Great Depression. Dr. McLean, a local doctor who served a county-wide population from various offices over time in Oregon City, started the Physicians Association of Clackamas County (PACC) with two other partners in 1938. He has explained that the first attempts to form an association began in 1932, so the period of significance under Criterion A in the area of health and medicine is 1932-1938. Further, the house is locally significant under Criterion C for its architecture, possessing high artistic value and representing the distinctive characteristics of the most popular regional trends of the 1920s, especially the Colonial Revival style. The house, designed and built by the Henderson-Bankus Company, was completed in 1927; therefore, this is its period of significance under Criterion C.<sup>20</sup> It is listed on the West Linn Historic Inventory and has been city-owned and maintained since 1969.

Narrative Statement of Significance (Provide at least one paragraph for each area of significance.)

## Pre-Contact History of West Linn<sup>21</sup>

The long history of human settlement and gathering in West Linn and its vicinity has always revolved around Willamette Falls. The falls are a magnificent natural feature. Water spills about 40 feet down over a horseshoe-shaped basaltic reef, with similar topography and rocky "terraces" of basalt at the banks on either side of the Willamette River. The river frontage where West Linn is located includes the falls, a major source of food for the Indians of the lower Willamette Valley before white settlers and explorers came. The location provided excellent salmon fishing, as well as good habitat for Pacific lamprey, sturgeon, and smelt. The falls served also as a historic trading center for inter-tribe commerce and communication, predominantly Kalapuyan, Molala, and Clackamas Chinookan Indians. The Kalapuya resided generally westward, above Willamette Falls, while

<sup>&</sup>lt;sup>19</sup> "The United States of America, Appellant, vs. Oregon State Medical Society, Oregon Physicians Service, Clackamas County Medical Society, et al.," Transcript of Record [Vol. II], Supreme Court of the United States, October term 1951, 1157.

<sup>&</sup>lt;sup>20</sup> "\$18,000 Home of Dr. E. H. MacLean [sic] Nearly Finished," Oregon Journal, October 2, 1927, 34.

<sup>&</sup>lt;sup>21</sup> Past archaeological investigations have identified three pre- and post-contact sites (35CL0009, 35CL0013, and 35CL0019) in the vicinity of the McLean House property, all of which have experienced some degree of disturbance from modern machinery, I-205 bridge construction, looters, flooding, and erosion. While there is the potential for archaeological material near or on the McLean House property, this nomination focuses on the property's significance for its association with the development of the Physicians' Association of Clackamas County and as an excellent local example of the Colonial Revival style.

(Expires 5/31/2025)

#### McLean, Edward and Anne, House

Name of Property

Clackamas Co., OR

County and State

the Molala inhabited the Cascades and its foothills. <sup>22</sup> Chinook Indians lived along the lower Columbia River from the area around The Dalles to the sea and also along the Willamette River. The traditional homelands of the Clackamas Chinook people included the Willamette River basin from the Tualatin River downstream to what is now Portland, as well as along several smaller tributaries such as Abernethy Creek. <sup>23</sup> Chinookan peoples prior to European contact were among the most populous native groups in all of the Americas north of Mexico City. <sup>24</sup>

#### **Settler-era Claims and Early History**

Britain and the United States agreed on a joint occupation treaty within the Oregon Territory by 1818. The territory at that time was very large, from California to Alaska and east to Wyoming. One of the earliest white settlers in the Willamette Falls region was John McLoughlin, a Canadian-born Hudson's Bay Company trader and doctor, who made a claim to the Oregon City site in 1829. McLoughlin constructed the first lumber mill in the Pacific Northwest. Although Willamette Falls was a natural transportation barrier to boats or ships, it also represented an incredible potential source of power for early settler industries such as paper mills.

Neither Britain nor the U.S. recognized the sovereignty of the native peoples who lived in the territory (nor elsewhere in North America), and the U.S. wished to expand quickly westward. The federal government formally granted white American "squatter's rights" in 1841, and followed that with the Donation Land Claim (DLC) Act of 1850.<sup>25</sup> The legislation provided 640 acres of land to every married white man who would live on and improve the land (or 320 acres to single white men), thereby enabling American expansion. John McLoughlin, as a Canadian, lost part of his land claim to Reverend Jason Lee, an American who had established a Methodist mission near Salem. A man in Lee's group established a dwelling and a store on the large island in the Willamette River that McLoughlin had claimed and partly cleared of timber.

During the 1830s, Native Americans fell sick and died in large numbers from European-based diseases to which they had no immunity, all while their historic living, travel, and sustenance patterns were being disrupted by white settlements. <sup>26</sup> Kalapuyan populations were decimated by malaria, and the Clackamas and other Lower Columbia Chinooks were unable to perform traditional ceremonies or even bury the sheer numbers of their dead. <sup>27</sup> By 1835, only a single village remained in the vicinity of the falls, and it was composed of survivors of several tribes. They have generally been identified as Clowewalla Clackamas, Willamette Falls, or Willamette Tumwater Indians. <sup>28</sup> It is estimated that 90% of the tribal people living in the falls vicinity were wiped out by the epidemic. <sup>29</sup>

In 1840, a man named Robert Moore had traveled west from Illinois to settle along the banks of the Willamette River, affiliated with Lee's Methodist mission.<sup>30</sup> Moore negotiated for the purchase of about a thousand acres of land from Chief Wanaxha of the Chinookan tribe in residence, the Clowewalla.<sup>31</sup> Reportedly, Moore purchased the land with the stipulation that the Native Americans could continue to live at the site.<sup>32</sup> Moore built a cabin on the slope overlooking the falls and in 1843, he platted "Robin's Nest," which was renamed Linn

Beckham, Stephen Dow, "The Willamette Falls Fishery: Tribal Use and Occupancy, Treaties, Reserved Rights,
 Adjudicated Claims, and Tribal Fishing in the Modern Era," Confederated Tribes of the Grand Ronde Community, 2018, 3.
 Tom Connolly, "Cultural Resources Planning Document for the Oregon City-West Linn Pedestrian & Bicycle Bridge Concept Plan (Redacted Version), May 12, 2021, 1.

<sup>&</sup>lt;sup>24</sup> Rick Rubin, "Deadly August," Northwest Magazine, *The Oregonian*, August 14, 1983, 41.

<sup>&</sup>lt;sup>25</sup> John Suval, "The Nomadic Race to Which I Belong: Squatter Democracy and the Claiming of Oregon." *Oregon Historical Quarterly*, Vol. 118 No. 3, 2017. 311-315.

<sup>&</sup>lt;sup>26</sup> Laurie Matthews, et al, *Willamette Falls Legacy Project Cultural Landscape Report.* Public draft, Oct. 2017, 67-68. <sup>27</sup> Ibid.

<sup>28</sup> Beckham, 3.

<sup>&</sup>lt;sup>29</sup> Kimberli Fitzgerald and Amy McFeeters-Krone, "City of West Linn Historic Context Statement, Willamette and Holly Grove Neighborhoods." 2006, 6.

<sup>&</sup>lt;sup>30</sup> Koler/Morrison Planning Consultants, "Clackamas County, Oregon Historic Context Statement," 1990, 4.

<sup>31</sup> Beckham, 55.

<sup>&</sup>lt;sup>32</sup> John Klatt, West Linn City Hall Eligibility Form, Section 8.

(Expires 5/31/2025)

## McLean, Edward and Anne, House

Name of Property

Clackamas Co., OR

County and State

City in 1845.<sup>33</sup> Hugh Burns, a blacksmith originally from Ireland, platted an area just north of Robert Moore's claim in 1842 and called it Multnomah City. Moore and Burns were part of the group of 52 American settlers who established Oregon's first provisional government at Champoeg in 1843.<sup>34</sup> Both men established ferries across the Willamette River.<sup>35</sup>

#### West Linn 1840s to 1890

Linn City was located on "Moore's Island" below the Falls, as well as on the area now occupied by the Willamette Locks. By 1846, Robert Moore had built flour and lumber mills, as well as a small hotel in Linn City. The little town of Multnomah City was also initially promising, but it appeared to have been eclipsed after a decade or so by the more accommodating river frontage at Linn City, just above Multnomah City. Moore constructed a series of improvements to Linn City, including a breakwater, where boats could tie on for loading and unloading of freight, which could be portaged around the falls. The town of Linn City was destroyed by two back-to-back disasters. Not long after Moore died in 1857, a fire destroyed the sawmill, gristmill, wharves, and a docked steamer ship. Even as the town began to rebuild, a catastrophic flood wiped away the town; two houses were all that survived. Hugh Burns left Oregon for San Francisco in the early 1860s after the death of a man he much admired, Dr. John McLoughlin. Burns died there in 1870.

Federal representatives negotiated a treaty with the Kalapuya and other tribes of the Willamette in January 1855. In 1856, the tribes from throughout western Oregon were marched to the Grand Ronde reservation on the Oregon coast, an event the tribes call the "trail of tears." Though treaties guaranteed continued Indian fishing rights at Willamette Falls, access was severely curtailed by industry, by commercial non-Indian fishing enterprises, and by state regulations throughout the first half of the 20<sup>th</sup> Century.<sup>40</sup>

Starting in about 1850, the communities of Oregon City, Canemah, Linn City, Milwaukie, and other regional towns developed a shipping economy, with a large number of sidewheel and sternwheel steamers built to take advantage of the Willamette River as transportation for people and commerce.<sup>41</sup> It was not until 1868 that development began to occur again at the west bank of the Willamette. The Willamette Transportation Locks Co. began excavating for a system of locks at the Falls, a project that got a boost from the state in 1870. When completed in 1873 the locks provided a new passageway for river vessels and have remained in almost continuous use. The U.S. Army Corps of Engineers purchased ownership of the locks in 1915.

<sup>&</sup>lt;sup>33</sup> West Linn Bicentennial Committee, "Just Yesterday: A Brief Story of West Linn, Oregon." West Linn, Oregon, 1976, 2 (unnumbered).

<sup>&</sup>lt;sup>34</sup> "Men Who Saved Oregon," *Oregonian*, April 29, 1901, 6.

<sup>&</sup>lt;sup>35</sup> The specific location of Hugh Burns' cabin, constructed in the early 1840s, was said to be on the McLean House property. A written document noting it was "from an interview with Edward N. McLean, son of Dr. Edward H. McClean, done May, 2002" states that the cabin had burned some time before the McLean family purchased the property and "only remnants of timber were found in the ground" (Judy Nelson, "McLean House History- just a start," email to Roger Shepherd, May 23, 2002). The cabin remnants were said to be close to a lilac tree in the traffic circle, and the lilac itself originally planted by the Burns family; it is not clear where the lilac tree was, but it does not appear to be extant on the property. Darby noted as well that a ferry landing established by Burns, c. 1849, is in the vicinity (Kent and Darby, Oregon archaeological survey form 1977/ 2006).

<sup>&</sup>lt;sup>36</sup> West Linn Bicentennial Committee, "Just Yesterday: A Brief Story of West Linn, Oregon." West Linn, Oregon, 1976.

<sup>&</sup>lt;sup>37</sup> "Men Who Saved Oregon," *Oregonian*, April 29, 1901, 6.

<sup>&</sup>lt;sup>38</sup> Bergquist, Timothy, PhD. "Hugh Daniel Burns (1807-1870)," entry for the Oregon Encyclopedia, updated April 29, 2020. Portland State University and the Oregon Historical Society, accessed online at https://www.oregonencyclopedia.org/articles/burns-hugh-daniel/#.X-vlqBalY2x

<sup>&</sup>lt;sup>39</sup> David Lewis, "Willamette Valley Treaties." *Oregon Encyclopedia* entry, Oregon Historical Society, updated January 2021. Accessed at https://www.oregonencyclopedia.org/articles/willamette\_valley\_treaties/#.YNZLe0xlA2x <sup>40</sup> Beckham. 66.

<sup>&</sup>lt;sup>41</sup> William D. Welch, 20-21.

(Expires 5/31/2025)

#### McLean, Edward and Anne, House

Name of Property

Clackamas Co., OR

County and State

Railroads were first extended from East Portland to Oregon City in 1869 under Ben Holliday's Oregon and California Railroad (O&CRR).<sup>42</sup> In 1893, the East Side Railway was completed between Oregon City and Portland, which was an electric interurban rail line, more convenient for local travel and commuters.<sup>43</sup> The region saw a huge growth in the paper and pulp mill industry in the late 1880s. Mills were constructed to take advantage of the cheap power supplied by the falls and the readily available forests for raw materials. The first bridge over the Willamette between Oregon City and the early communities of West Linn, a 470-foot span, was constructed in 1888. That same year, the Willamette Falls Pulp and Paper Company built a pulp mill where Linn City had formerly stood. Several other mills followed in quick succession, including the Crown mill.

## History of West Linn from 1890 and the Holly Gardens/ Bolton area

The Bolton family acquired the land north of Hugh Burns' DLC, and the area became known as West Oregon City. 44 The Boltons sold off parts of the property in the late 1880s through 1900. The town site named Bolton was platted in 1890. 45 At this time, the settlements that later became West Linn included three separate communities; Willamette City, Sunset, and Bolton. Bolton is located near the site of the former Multnomah City, a small community planned by Hugh Burns in 1842, while Sunset is located south of Bolton on the hill behind the paper mill. 46 The City of West Linn was incorporated in the year 1913. The adjacent town of Willamette City, later simply called Willamette, incorporated in 1908, and was established by the Willamette Falls Electric Company that eventually became PGE. By 1915, Willamette sought to buy water rights from West Linn and the Clackamas River. 47 Ultimately the two communities voted to support a merger, and by 1916 the City of West Linn had annexed Willamette.

The Holly Gardens area of West Linn is located in the area first platted as Multnomah City and is now part of the larger Bolton neighborhood. The surrounding area was platted in 1913 by the Moody Investment Company as part of Unit "D" of the West Oregon City Plat, also known as "Moody's Subdivision." The Moody Investment Company was owned by Franklin Griffith, the president of Portland General Electric. 48 The name "Holly Gardens" appears to have been coined by the Moody Investment Co. in about 1920, initially as the name of the area immediately south of the Bolton plat. 49 As the west bank of the Willamette River grew, its different areas attracted different populations. Merchants and professionals, mostly from Oregon City, were drawn to Holly Gardens. The workers for these stores and offices began to build homes in Bolton, north of the Moody Investment Co. property. Mill owners and managers were buying property in West Oregon City, just above the mills, and most of the mill workers were located on top of the hill in "Weslynn" later called Sunset. 50 Newspapers reported the first few houses constructed in the West Oregon City area of West Linn in 1920. 51

At the end of 1922, a new concrete-reinforced arch bridge was completed between Oregon City and West Linn. Designed by Conde B. McCullough, the bridge also enabled a new paved highway route north from West Linn to Lake Oswego and on to Portland.<sup>52</sup> While still very much a mill town whose residents were involved in

<sup>&</sup>lt;sup>42</sup> Koler et al. 10.

<sup>&</sup>lt;sup>43</sup> West Linn Historic Resources Advisory Board, and City of West Linn and Oregon SHPO staff, "Willamette Historic District," NRIS #09000768, 2013, 12.

<sup>&</sup>lt;sup>44</sup> Note that the two communities of Oregon City and West Linn (once "West Oregon City") are separated only by the Willamette River, and their histories are intertwined. Defining a local level of significance in this nomination is technically within the boundaries of West Linn, but Oregon City is also discussed at length within the arguments for both Criteria A and C.

<sup>&</sup>lt;sup>45</sup> Koler et al, 10.

<sup>&</sup>lt;sup>46</sup> Gratreak, 13.

<sup>&</sup>lt;sup>47</sup> West Linn Historical Society website, https://www.westlinnhistory.org/history/annexation-of-willamette

<sup>&</sup>lt;sup>48</sup> Bolton Neighborhood Association, "Historic Bolton Neighborhood Walking Tour," 2008.

<sup>&</sup>lt;sup>49</sup> The plat of "Holly Gardens" was a part of the extensive Moody Investment Co. land, first platted as West Oregon City in 1913 in "units." "Holly Gardens" was at the north end of this ownership, abutting the 1890 Bolton plat. <sup>50</sup> Gates, 26

<sup>&</sup>lt;sup>51</sup> "First House in New Addition at West Linn," *Oregon City Enterprise*, April 9, 1920, 3.

<sup>&</sup>lt;sup>52</sup> Gates, 46.

(Expires 5/31/2025)

#### McLean, Edward and Anne, House

Name of Property

Clackamas Co., OR

County and State

mill operations in one way or another, West Linn began a slow transition to becoming a bedroom community of Portland with this "super" highway. In 1928 the Crown-Willamette mill merged with the Zellerbach Paper Company to form the Crown Zellerbach Paper Company, which at that time was the largest paper company on the west coast.<sup>53</sup>

#### **McLean House**

In March 1922, Edward McLean formally purchased lots 16 and 24 of "Unit D" from the Moody Company, with the provision that the property would receive water and electric service as soon as a primary residence was nearing completion, and that portions of Holly Street and River Street would be graded and graveled to at least 16' wide within the year. McLean appears to have made an agreement to purchase the property some months earlier, though, since real estate ads as early as January 1922 used the names of esteemed buyers, including Dr. McLean, to entice other buyers to the Holly Gardens area of West Linn, as it was called by then. by the mid-1950s, the entire area platted by the Moody Company south of the Bolton plat was referred to as "Holly Gardens," but subsequently the larger area has become known as "Bolton." The McLeans were listed in the 1928 through 1931 Oregon City/ Clackamas County directories as residing simply at "Holly Gardens," and by 1941 as residing at "River Rd, Holly Gardens, West Linn," with no street number.

The McLeans hired the Henderson-Bankus Company to design and build a house on the 4-acre parcel of land. Reportedly, a horse-drawn scoop was used to dig out the foundation for the house. A number of cultural artifacts were found, but "were considered so common they were tossed aside: bead ornaments, bones, stone implements, grinding stones, arrowheads, and ax heads." Holly Street at that time consisted of a plank road on the hillside above the Willamette River, and River Street did not extend more than a hundred yards north of the end of Holly Street. 59

In October 1927, the house on the McLeans' property was completed. <sup>60</sup> The City of West Linn was not particularly speedy in adding to the infrastructure of the Holly Gardens district. A 1925 map illustrating water service in the area did not yet extend services to the property. <sup>61</sup> In 1928, the City council agreed to fund a sewer system, a cast-iron water main extension north along River St. (from Holly), new electric light poles installed in the same area, and the final grading of River Street. <sup>62</sup> Lot 9 of this same "Unit D" plat, immediately to the west of the four-acre McLean property, was subdivided by G.E. Hollowell in 1926, creating a cul-de-sac with lots and a circular drive at the end of Grove Street called Holly Grove. <sup>63</sup>

Both Edward and Anne McLean were keenly interested in the development of landscaping and plantings on the property. Together they put in an arboretum of trees and shrubs, a vegetable and flower garden, a rose garden, tennis court, and a pony barn on the property. No site drawings of the gardens, yard areas, or pony barn have been located, but a 1936 aerial view of the property (Figure 15) shows some possible structures closer to the water's edge. During most of Dr. McLean's career as a physician, he worked in Oregon City and took a ferry across the river on his daily commute to and from work.

<sup>&</sup>lt;sup>53</sup> Fitzgerald and McFeeters-Krone, 12.

<sup>&</sup>lt;sup>54</sup> Contract agreement between Moody Investment Co. and Edward H. McLean, 1922, held at City of West Linn archives.

<sup>&</sup>lt;sup>55</sup> [Ad], Banner-Courier (Oregon City), January 5, 1922, 6.

<sup>&</sup>lt;sup>56</sup> See, for example, West Linn City Planning Commission, April 1954 street map of West Linn showing "Holly Gardens."

<sup>&</sup>lt;sup>57</sup> Pacific Telephone & Telegraph Co. Directories, "Clackamas County," [1927] or "Oregon City and Clackamas County," [1928, 1929, 1931, 1933] or "Oregon City, West Linn, and Gladstone," [1941], 112.

<sup>&</sup>lt;sup>58</sup> Nelson.

<sup>&</sup>lt;sup>59</sup> Nelson

<sup>60 &</sup>quot;\$18,000 Home of Dr. E. H. MacLean [sic] Nearly Finished," Oregon Journal, October 2, 1927, 34.

<sup>61 [</sup>map], R. S. Milln, "West Linn, ORE," 1925.

<sup>62</sup> West Linn City council meeting minutes for April 4, August 1, and October 3, all in 1928.

<sup>&</sup>lt;sup>63</sup> Fitzgerald and McFeeters-Krone, 4.

(Expires 5/31/2025)

## McLean, Edward and Anne, House

Name of Property

Clackamas Co., OR

County and State

By 1930, the couple resided in the residence with children Mason, Anna, Edward N., and Margaret, along with a maid, Alma E. Netzel.<sup>64</sup> Their youngest daughter Jean was born a few years later. Laura Hayes was listed on the 1940 census in the employment of the family.

#### **Design of the McLean House**

The design of the house illustrates its period of construction. As author Virginia McAlester put it in her immensely popular American architectural style guide, a "burst of period fashions drew on the complete historical spectrum of European and Colonial American housing styles and dominated domestic building during the 1920s and '30s." The "period" houses that the upper and upper-middle classes aspired to in the larger Portland region, including West Linn, were often based on English models, especially Tudor revival and English Cottage styles. Though based on historical models, the residences built in the Colonial Revival, Arts & Crafts, English Cottage, and the new American style of Craftsman all were seen as more orderly, more spacious, and brighter than the heavy, vertical Victorian styles that came before these period revival styles.

Lasting longer than any other architectural style in popularity, the Colonial Revival style in Oregon began in the 1880s and extended as late as about 1950. Early designs used a wide variety of other stylistic influences, including Victorian-era Queen Anne features. Colonial Revival style is essentially a somewhat formal, axial, and restrained style as seen in 18th-century and early 19th-century "great houses" of the east coast. Roofs were most often hipped or side-gabled, sometimes with telescoping gable wings; siding was lap siding or shingles (often brick in later phases); and windows were symmetrically located, typically double-hung windows with multiple panes in top and sometimes multiples below as well; with working wood louvered shutters. Entries were generally scaled to the ground floor, without a significant porch, but with an elaborate surround and sidelights. It was by no means rare to see stylistic influences from another popular style, such as an English style, in a Colonial Revival design during its first phase of popularity. Virginia McAlester commented on the style: "Details from two or more of these precedents are freely combined in many examples so that pure copies of colonial homes are far less common than eclectic examples." Each of the style in the st

During the late 1920s and 1930s, a more "modern" type of Colonial Revival architecture came into vogue, in which architects went back to the source material, the early Georgian and Adam homes of the east coast. These more "accurate" revival styles tended not to use some of the more obvious or exaggerated stylistic markers such as pronounced eave returns, highly classical pedimented entries, and stylized oval windows. <sup>69</sup> A local example of this "high style" Colonial Revival, directly influenced by New England Colonial precedents, is the John P. Cleland House (14343 S. Clackamas River Road, also see Figure 20a), a house about 10 years later than the McLean House and designed by a Toronto architect. <sup>70</sup>

The English Cottage style was also popular in Oregon in approximately 1910-1935, and as noted by author and architectural historian Rosalind Clark, "[m]any examples can be found throughout the state, especially in expensive neighborhoods." <sup>71</sup> Like Colonial Revival styles, English Cottage designs also use multipane windows, often with shutters. One of the more unusual features of this period revival style was the visual approximation of a historic thatched roof, but made of shingles. <sup>72</sup>

<sup>&</sup>lt;sup>64</sup> U.S. Census, 1930.

<sup>65</sup> Virginia and Lee McAlester, A Field Guide to American Houses (New York: Alfred A. Knopf, 1984), 319.

<sup>66</sup> Hawkins and Willingham, 210-217.

<sup>67</sup> Ibid, 218, 250.

<sup>&</sup>lt;sup>68</sup> Virginia and Lee McAlester, 324.

<sup>&</sup>lt;sup>69</sup> Virginia and Lee McAlester, 324.

<sup>&</sup>lt;sup>70</sup> Hawkins and Willingham, 248.

<sup>&</sup>lt;sup>71</sup> Rosalind Clark, *Oregon Style: Architecture from 1840 to the 1950s.* (Portland: Professional Book Center, Inc., 1983), 154.

<sup>&</sup>lt;sup>72</sup> Ibid.

(Expires 5/31/2025)

#### McLean, Edward and Anne, House

Name of Property

Clackamas Co., OR

County and State

The design of the McLean House was not done by a licensed architect, but the house was designed by a firm that knew and appreciated quality craftsmanship and appropriate detail. The blending of the Colonial Revival style (as seen in the overall symmetrical composition, multipane windows, entry portico with columns and pilasters, and other details) with an English Cottage-style "thatched" roof combines two closely allied building styles. The result was a gracious and semi-formal design, well-suited to the setting and the neighborhood, and constructed with many beautiful details. The house is also, in its blending of an influence from another style into a Colonial Revival design, an excellent representation of the eclectic phase of Colonial Revival style in Oregon and in West Linn.

#### Henderson-Bankus Co.

The builders of the McLean House and the primary designers as well, presumably working closely with the McLeans, were the Henderson-Bankus Company. The Henderson-Bankus Co. began operations in Portland in 1921. The company first advertised as realtors, and then within a few years as realtor-builders. The company was owned by Elmer Bankus, who grew up in Portland with ties to the pulp and paper mill industry. Elmer's father was the manager of a Crown-Willamette mill in Camas, Washington. The other letterhead name in the company was L. R. Henderson, a builder with experience in the Portland market. The company sold lots in many new neighborhood developments in Portland as residential construction was rapidly expanding in the early 1920s, such as Alameda Park and the adjacent Homedale, Mock Crest, Rose City Park, Laurelhurst, and various Mt. Tabor subdivisions. Increasingly, the Henderson-Bankus Company also began to construct highend residences within these subdivisions. A newspaper article about the completion of the McLean House in 1927 noted that the Henderson-Bankus Co. was also finishing another residence outside of West Linn on SE Concord Drive (in Milwaukie).

Despite the fact that neither Henderson nor Bankus were architects, the company operated similarly to many other builder-designers operating within the regional residential housing market during this time, and the drawings for the McLean house note specifically "plans & construction by Henderson-Bankus Co." Henderson-Bankus built and designed several other houses, such as a residence at 7119 N. Fowler Avenue in the Mock Crest development in Portland, also completed in 1927 and also Colonial Revival in style.<sup>77</sup>

The Mock Crest subdivision in North Portland included 27 acres and was developed by the Henderson-Bankus Company. Another home built there by Henderson-Bankus was a model home at 7211 N. Fowler designed by J. Lister Holmes, a Seattle architect, in a design competition sponsored by the Oregonian newspaper. The stairway newel post heads in the house were carved by one of the principals of the Henderson-Bankus Co., probably Henderson. The West Coast Woods Model Home, as it was called, was widely publicized and was listed on the National Register of Historic Places in 2002. Another very grand Tudor-style house at NE 39<sup>th</sup> Avenue and Wistaria in Portland was built by the company in 1925.

Bankus later moved to Brookings, Oregon, where he was one of several people advocating for Curry County to secede from Oregon and join California in 1941, in hopes that mineral resources would get more rapidly mined under California's management.<sup>81</sup> Yet he also became a benefactor to the Brookings community, which had

<sup>&</sup>lt;sup>73</sup> In 1920, Elmer Bankus had worked at a Portland company called the Cleveland-Henderson Co. It is not known if this Henderson was the same Henderson in the Henderson-Bankus Co.

<sup>&</sup>lt;sup>74</sup> Bradley Dale Richardson, "The Forgotten Front: Gender, Labor, and Politics in Camas, Washington, and the Northwest Paper Industry, 1913-1918," Thesis for Portland State University, 2015, 61-63.

<sup>&</sup>lt;sup>75</sup> "Tabor Slope Building Up," *Oregonian*, August 12, 1923, 20; [ad], *Oregonian*, October 8, 1922, 8.

<sup>&</sup>lt;sup>76</sup> "\$18,000 Home of Dr. E. H. MacLean [sic] Nearly Finished," *Oregon Journal*, October 2, 1927, 34.

<sup>&</sup>lt;sup>77</sup> Oregon Historic Sites Database

<sup>&</sup>lt;sup>78</sup> Bruce Holmes Drake and Eileen Drake, *West Coast Woods Model Home*, National Register of Historic Places Nomination Form. National Park Service, 2002, 8:9.

<sup>&</sup>lt;sup>79</sup> See, for instance, "West Coast Woods Model Home," *The Timberman*, February 1928, Vol. 29 No. 4, 37.

<sup>80 &</sup>quot;25,000 Portland Homes Built in Past Five Years," Oregon Journal, December 13, 1925, 23.

<sup>81 &</sup>quot;Curry County Wants to Become California Unit," Roseburg News-Review, October 3, 1941, 1.

(Expires 5/31/2025)

## McLean, Edward and Anne, House

Name of Property

Clackamas Co., OR

County and State

been devastated after the closure of its local lumber mill closed. Bankus donated many important sites and even infrastructure to the community, and has been memorialized in the name of the high school athletics arena, a local fountain, and other sites and buildings there.<sup>82</sup>

#### Dr. Edward McLean and Anne M. Cooper

Edward Huntington McLean was born in 1886 in Linkville, Oregon, which was later renamed Klamath Falls. His father was a Presbyterian minister and missionary who brought the family from Oregon, where Edward spent his childhood, to Puerto Rico where he attended high school. Edward then attended Princeton University, graduating in 1908, and Columbia University, graduating in 1912 with a medical degree. During his internship and surgical fellowship at St. Luke's Hospital in New York, he met a young nurse, Anne Cooper, who became his wife some years later. In 1915-1916, Edward served as a captain in the Oregon National Guard stationed on the Mexican border. All Dr. McLean also became an assistant professor of pathology at the University of Oregon's medical school campus in Portland during this period. He had an office in Portland in 1916 at the Medical Building and resided for a time on East 15th Avenue. In 1917 he served as one of the volunteer physicians on staff in Portland at the People's Institute, a free medical clinic and dispensary for the poor.

Anne M. Cooper was born in Delaware in 1888. Her father was a homeopathic physician, and Anne went into nursing, graduating from the St. Luke's Hospital Training School for Nurses in New York in 1913.<sup>88</sup> After her marriage to Edward McLean in 1916, she did continue to work off and on, as a nurse, an assistant at her husband's medical office in Oregon City, and as an anesthetist from 1923-1926.<sup>89</sup> Anne also taught home nursing courses for the American Red Cross during World War II.<sup>90</sup> The McLean's five children were born between 1917 and 1933. The couple moved to Oregon City in 1919 with their two very young children, both of whom had been born in New Jersey.<sup>91</sup> The McLeans first rented a house at 901 16<sup>th</sup> Street in Oregon City.<sup>92</sup> They later resided in the James Roake house (1103 Washington Street) in Oregon City during the early 1920s.<sup>93</sup> In 1927, when the house along the riverfront was complete, the family moved to West Linn.

#### Professional Career of Edward H. McLean in Oregon

Dr. McLean joined Dr. Frank Mount in Dr. Mount's family practice in Oregon City in 1919.<sup>94</sup> Edward McLean and Guy Mount, Frank's cousin, had both graduated from Columbia University in 1912, which was McLean's first connection to the "Mount Doctors," brothers who ran the Oregon City Hospital.

<sup>&</sup>lt;sup>82</sup> Laurel Gerkman, "As It Was: Elmer Bankus Sustains and Improves Brookings, Ore.," Jefferson Public Radio, 2018: https://www.ijpr.org/show/as-it-was/2018-08-07/as-it-was-elmer-bankus-sustains-and-improves-brookings-ore

<sup>&</sup>lt;sup>83</sup> "Rites Set Thursday for Dr. McLean, 84," *Oregon Journal*, February 24, 1971, 7. The Grants Pass house the elder McLean family lived in is listed on the National Register: Kay Atwood, *Robert and Lucy McLean House*, NRIS #84003020. National Register of Historic Places Nomination Form, National Park Service, 1984. The house also has a medical history; it became the first home of the Good Samaritan Hospital in 1913.

<sup>&</sup>lt;sup>84</sup> George Palmer Putnam, "Drill Cut; 4th of July Welcomed," *The Oregonian*, July 9, 1916, 5.

<sup>85</sup> Putnam, 5.

<sup>86</sup> R. L. Polk City Directory, Portland 1916, 796.

<sup>&</sup>lt;sup>87</sup> Edyth Knight Holmes, "People's Institute in New Quarters," *Oregonian*, February 11, 1917, 14. Dr. Frank Mount was also later involved with this organization, see People's Institute digital records at OHSU, c. 1928, at <a href="https://digitalcollections.ohsu.edu/record/3584/files/health">https://digitalcollections.ohsu.edu/record/3584/files/health</a> 265.pdf.

<sup>&</sup>lt;sup>88</sup> St. Luke's Alumnae Association, *History of the St. Luke's Hospital Training School for Nurses: fiftieth anniversary.* New York, 1938, 217 (listing for McLean, Mrs. Edward H.).

<sup>89</sup> Ibid. Also [re: wedding], Putnam, 5.

<sup>90</sup> Mike Watters, "The History of McLean Park and House," pamphlet by Friends of McLean Park and House, 2022, 4.

<sup>&</sup>lt;sup>91</sup> 1920 U. S. Census

<sup>92</sup> Ibid.

<sup>&</sup>lt;sup>93</sup> Alex McMurry, "1103 Washington St," Oregon City Historic Resource Survey Form, 2002.

<sup>&</sup>lt;sup>94</sup> Dr. Frank Mount was a nephew of the "Mount Doctors," brothers from a large family who included Hugh, Guy and Albert Mount, all physicians, and Clyde, a dentist. Frank Mount joined this group which took over operation of the Oregon City

(Expires 5/31/2025)

## McLean, Edward and Anne, House

Name of Property

Clackamas Co., OR

County and State

Doctors McLean and Frank Mount made house calls on primitive one-lane roads to many rural communities including Estacada and Molalla. The pair vaccinated 121 Oregon City schoolchildren in a morning's work to prevent a smallpox epidemic in 1920. Dr. McLean had worked for a short time in the Panama Canal Zone at Gorgas Hospital, and it was this experience that enabled him to identify Oswego Lake as a source of endemic malaria in his practice in Oregon City in 1920. Py 1923, though, Dr. McLean decided to open his own medical office. By this time, Dr. McLean was already deeply interested in improving systems of local health care.

As Chair of the local Kiwanis Club, Dr. McLean had the civic backing for a proposal to reexamine health supervision in Clackamas County. He presented his ideas in December 1923, first to the Clackamas County Court and then to the Clackamas Budget Commission, who accepted the proposal. The plan involved the State Health Board employing a full time physician and two nurses to replace Oregon City and County health officers and the County Physician, supported in part by the Rockefeller Foundation. Dr. McLean was not only committed to a local medical practice, he understood that he would have to advocate for changes to the system in order to see improvements.

When Dr. McLean opened his own office, he located it in Oregon City, across from the courthouse at 720 Main St., which was probably in the Roos Building on Main Street. Dr. Edward Huntington McLean was listed in a Columbia University alumni directory at the Roos Building in Oregon City, now at address 722-724 Main Street. Dr. In 1937, he then commissioned a new building and established a clinic in Oregon City, the McLean Clinic (406 7th Street). The design of the clinic was said to be similar to a small library on the Princeton campus admired by McLean. The location of the new medical office was on top of the bluff, looking down over the lower part of Oregon City. They said he'd be out of business in a year, said Dr. Rudolph Stevens in a 1982 interview, because the primary businesses in Oregon City were all located downtown, below the bluff. Just across High Street from the clinic, another project was constructed in 1937: the Singer Creek Falls and stone steps, funded by the depression-era WPA.

## Physicians' Association of Clackamas County (PACC)

While Dr. McLean's contributions to health care in Oregon City and in Clackamas County were important, he may be remembered most for developing and launching the Physicians' Association of Clackamas County (PACC) in the depths of the great depression. The PACC was unique for its time, not only as a very early Health Maintenance Organization (HMO) using the prepaid medical care foundation model, but also serving as a national test case in a Federal anti-trust lawsuit brought against the PACC and several other Oregon managed-care models. Dr. McLean and the PACC emerged victorious from the lawsuit and the PACC went on to prove itself as a national model for improving health care delivery. Yet for mill workers and their

Hospital from 1912 through the 1920s. [Pat Erigero, "Dr. Hugh Mount Residence," Oregon Inventory of Historic Properties Historic Resource Inventory Form, 1982.]

<sup>&</sup>lt;sup>95</sup> Harden, C4. Drs. McLean and Mount were listed in the 1920 Oregon City directory at 804 ½ Main St., Oregon City. <sup>96</sup> "Pupils are Vaccinated," *Oregonian*, February 3, 1920, 8.

<sup>&</sup>lt;sup>97</sup> Friends of the McLean House, interpretive materials mounted in the McLean House, no date or author noted. <sup>98</sup> Mike Watters, 3.

<sup>&</sup>lt;sup>99</sup> "Plan for Health Service Proposed," *Oregon Journal*, December 7, 1923, 16; and "Health Plan Proposed," *Oregonian*, December 9, 1923, 4.

<sup>&</sup>lt;sup>100</sup> The address listed for McLean in the 1927-1933 Oregon City directories (and for Dr. Steele in 1933; no directory in 1932) is 720 Main Street. 720 Main St. in Oregon City is a building constructed in 1913; the Star Theatre. It would be plausible that McLean worked at one building in the 1920s, and then later in the Roos/ Club building next door in the 1930s, but the Star Theatre was and is only one story, with no upper office spaces. Nelson referred to the building McLean worked in as "the Nichols Building," 2. The building the doctors had offices in from as early as 1923 and continuing into the mid-1930s was very likely the Commercial Club/ Roos Building, purchased by George Nickles in 1950. <sup>101</sup> Columbia University Alumni Register, 1754-1931. New York: Columbia University Press, 1932, p.586. Accessed at https://babel.hathitrust.org/cgi/pt?id=uc1.b4525470&seg=7&q1=McLean

Kevin Harden, "Pioneer Physician: West Linn doctor introduced national insurance standard," West Linn Tidings, 1982
 [from clippings held in West Linn Library "Friends of McLean House" binders; no exact date or page noted.]
 Ibid.

(Expires 5/31/2025)

## McLean, Edward and Anne, House

Name of Property

Clackamas Co., OR

County and State

families in West Linn and Oregon City, the relationship between the group of physicians and the local population meant that real lives were improved. Hard times in the 1930s meant that health care was simply unaffordable for many families, especially in industrial or dangerous jobs such as mills. In the U.S. as late as 1940, out of every 100 persons, only 9 had hospital insurance and 2 had coverage for medical services.<sup>104</sup>

In the late 1930s, Dr. McLean and two other physicians who worked with him at the clinic; Dr. William O. Steele and Dr. John ("Jack") G. P. Cleland, were dismayed at both the cost and the limitations of health insurance that was available at the time to local residents of West Linn, Gladstone, and Oregon City, many of whom worked in the paper mills or for timber companies. This patient pool would probably be considered "high risk" today and the local doctors who worked with them were particularly interested in creating a better system of care. Mill employees at that time were often forced to travel more than a dozen miles to Portland for medical care under their existing medical policies. The Oregon City doctors formally launched the Physicians Association of Clackamas County (PACC) in 1938. The PACC's purpose was to provide health care coverage that was high quality, affordable, and designed around local needs and providers. It was underwritten by physicians and was strongly supported by industry and union leaders, residents, and local businesses. The doctors were willing to give the mill employees care for about 10 cents on the dollar. Dr. Rudolph Stevens was quoted, but "[t]here were times when they (the doctors in PACC) got a zero return on the dollar. The doctors of the PACC understood that people in West Linn needed medical care, and were willing to create a service that could work for mill families as well as the doctors. Importantly, PACC was a pre-paid health plan.

Prepaid group practice is generally a medical care delivery system which accepts responsibility for the organization, financing, and delivery of health care services for a specific and defined population. The PACC assumed responsibility for medical, hospital, and pharmaceutical services for enrolled members. Health Maintenance Organizations, or HMOs, generally fall under one of two models. One is the prepaid group practice type and the other is the medical care foundation type, also called individual practice association. The "Examples of this type of HMO...[include] the Physician Association of Clackamas County in Oregon.

The PACC, a nonprofit, physician-sponsored prepaid medical service plan, was specifically designed to assist the union mill workers in West Linn, Oregon City, and other Clackamas County communities with local timber-related industries. From the beginning, though, the PACC also worked with other groups in Clackamas County, including local high school athletes, their coaches and principals, as "a uniform system of accident insurance was organized." Physicians under this new system would be jointly paid by each athlete as well as by the school. The Clackamas County physicians who joined the association were not bound to treat only millworkers, as many other physicians or physician groups had been previously contracted to do in the Pacific Northwest lumber industries.

<sup>&</sup>lt;sup>104</sup> Jerome L. Schwartz, "Early History of Prepaid Medical Plans," *Bulletin of the History of Medicine*, Vol 39, No.5, Sept-Oct. 1965, 450.

<sup>&</sup>lt;sup>105</sup> American Association of Foundations for Medical Care (AAFMC) for the U. S. Department of Health and Human Services, "Physicians Association of Clackamas County: A Case Study of an IPA in Gladstone, Oregon," 1981 (?), 2. <sup>106</sup> Harden, C4.

<sup>&</sup>lt;sup>107</sup> AAFMC for the U. S. Dep't of Health & Human Services, 2.

<sup>&</sup>lt;sup>108</sup> Harden, C4.

<sup>&</sup>lt;sup>109</sup> "The Role of Prepaid Group Practice in Relieving the Medical Care Crisis," *Harvard Law Review*, Vol 84, No. 4 (February 1971), 901.

organization#ref130965: In the first model, physicians are organized into a group practice, and there is one insuring agency. The Kaiser Foundation Health Plan is one example. In the second model, there are a number of insurance companies. "The organization is a loose network of individual physicians, practicing individually and paid on a fee-forservice basis. The medical-care foundation reimburses the physicians from the prepaid fees of subscribers."

<sup>&</sup>lt;sup>112</sup> "Insure' Athletes," *Oregon Journal*, September 12, 1938, 21.

(Expires 5/31/2025)

## McLean, Edward and Anne, House

Name of Property

Clackamas Co., OR

County and State

By 1941, the PACC had grown to nineteen participants in Clackamas County, including doctors in Canby, Molalla, Lake Oswego, Milwaukie, Sandy, and Estacada. The primary administrative offices for PACC were in Oregon City, in the Barclay Building (701 Main St.). In December 1941, the Oregon Physicians' Service (OPS) was also established, a statewide organization that operated similarly to the PACC, but covering a different geographic area. The growth of the PACC itself as well as the launch of the OPS speaks to the basic soundness of the principles under which the PACC was organized.

## Development of the PACC and Dr. McLean's role

In 1938, the Physicians Association of Clackamas County was launched, becoming one of the first pre-paid health plans in the nation, and emerging from a partnership between a large local employer and a group of area physicians. 115 Yet it took years for the PACC to be developed, and Dr. Edward McLean was its primary driver. 116 Though no evidence has yet been found of exactly where any of the pre-launch development work took place, the period 1932 to 1938 has three potential locations for McLean; the offices on Main Street in Oregon City; McLean's clinic on High Street in Oregon City, completed in 1937, and Dr. McLean's own residence in West Linn, in his upstairs office.

Dr. McLean recalled that in 1930, several paper mills, including the Crown-Willamette and the Hawley Pulp & Paper Company, began seeking medical and surgical coverage for employees off the job. 117 He and others formed an association of doctors in Oregon City, and tried to get the contract for this service, but ultimately agreed to work under the commercial hospital association who won the contract with these paper mills; the Industrial Hospital Association. McLean said, "for some strange reason they... were always running at a loss, yet they were extremely anxious to keep those contracts." He noted that his income during this time was "extremely scant," and he and the other doctors threatened to withdraw from the arrangement several times in 1933 and 1934. Ultimately, the group of doctors revolted in 1936 or 1937 and decided to form a "partnership to take care of these contracts at the paper mills." He believed they could devise a system which would both be more affordable and more local for workers, but also would pay the doctors a fair amount. While there is little information available about the early development of the PACC, the first organization or partnership formed in 1932, and reorganized in 1936, to formally incorporate as the PACC in 1938.

The antitrust lawsuit brought by the Federal government (next section) lists various pieces of correspondence as formal exhibits, many dated in the years prior to the formation of the PACC in 1938. Almost all of these

<sup>&</sup>lt;sup>113</sup> Physicians and surgeons listed as the PACC in the R. L. Polk directory, 1941: Drs. Cleland, Eaton, Huycke, Mathews, McLean, A. Mount, G. Mount, Steele, G. Strickland, L. Strickland, Stuart, Hendry, Gilbert, Remly, Sweeney, McGraw, Todd, Cane, and Williams.

<sup>&</sup>lt;sup>114</sup> "The United States of America, Appellant, vs. Oregon State Medical Society, Oregon Physicians Service, Clackamas County Medical Society, et al.," Transcript of Record [Vol. II], Supreme Court of the United States, October term 1951, 1118.

<sup>&</sup>lt;sup>115</sup> Several sources have claimed that the PACC was the first prepaid medical services group in the U.S., but that status appears to belong to the Ross-Loos group which emerged in Los Angeles in the late 1920s. However, the PACC was certainly one of the first handful of such organizations nationally. There were only 15 prepaid medical care organizations operating in the U.S. by as late as 1948, according to *Congressional Record—Senate*, July 12, 1979. Also see Northwest Health Foundation website, "Our History," <a href="https://www.northwesthealth.org/history">https://www.northwesthealth.org/history</a>

<sup>&</sup>lt;sup>116</sup> This assertion is based on Dr. McLean's earlier interest in examining health care models; the names on the exhibits in the later Federal lawsuit, Drs. McLean and Steele (and not Dr. Cleland, the third partner); and the fact that Dr. Steele was new to the area in 1931 when he joined the practice, a young doctor of 26. ["Dr. W. O. Steele Jr." obituary, *Oregonian*, Jan. 17, 1982, 30.]

<sup>&</sup>lt;sup>117</sup> "The United States of America, Appellant, vs. Oregon State Medical Society, Oregon Physicians Service, Clackamas County Medical Society, et al.," Transcript of Record [Vol. II], Supreme Court of the United States, October term 1951, 1097.

<sup>&</sup>lt;sup>118</sup> Ibid, 1097.

<sup>&</sup>lt;sup>119</sup> Ibid, 1098.

<sup>&</sup>lt;sup>120</sup> Ibid, 1157.

(Expires 5/31/2025)

## McLean, Edward and Anne, House

Name of Property

Clackamas Co., OR

County and State

exhibits are addressed to (or are from) Dr. McLean, though many are addressed jointly to doctors McLean and Steele. 121 Only a few exhibits are addressed solely to Dr. Steele without Dr. McLean named as well, suggesting that the primary correspondence about the medical needs and methods of supplying those needs was done by Dr. McLean. As early as December 1930, a letter from Dr. McLean referenced the "Association of Doctors in Oregon City." 122 Despite Dr. McLean's health issues after 1946, he was also the named defendant and the sole physician to represent the PACC in the anti-trust hearings in 1948 and 1949. He was clearly the most knowledgeable as to its history and its detailed practices, and he served as its face and its voice.

Dr. McLean's work in improving health care for local doctors and local millworkers may have taken place both at his home and at his medical offices in Oregon City, but as discussed in the Comparisons section below, the house is the only resource of any of his offices to retain integrity. Dr. McLean's study at home was adjoining the bedroom he shared with his wife, and was the larger room. Throughout his life, he valued and spent significant time in this personal space. In the years leading up to 1938 when the PACC was just an idea, McLean may have engaged in correspondence, made calls, and compared information about his own and other regional examples of medical practices. The PACC itself may have historical importance above and beyond a local level, but the local impact of the PACC in West Linn and Oregon City is the focus of this nomination, though the record of the Federal hearing is the primary source material for Dr. McLean's account of the development of the PACC.

## Federal Lawsuit against the PACC

Prepaid medical plans prior to the 1960s were viewed by the U. S. government as monopolies. In 1948, the Department of Justice of the United States brought charges against a number of Oregon and Oregon County medical associations and groups, as well as against eight individual doctors who led these prepaid community healthcare groups. E. H. McLean was one of those doctors, identified as "a doctor at Oregon City, Oregon" and "an officer or director of one or more of the defendant corporations... during all or part of the conspiracy." The defendants were charged with engaging in a "conspiracy to restrain and monopolize interstate trade and commerce in the business of selling and furnishing pre-paid medical care" starting in January 1936, in alleged violation of the Sherman Antitrust Act. 124

The case was heard by federal judge Claude McColloch in October 1949, and he later ruled in favor of the Oregon doctors and medical groups. The judge found that the prepaid medical groups were "formed to meet the social need which had arisen for group medical care, eliminating the element of private profit, over and above legitimate hospital and medical charges." 125 Dr. McLean had testified to deny that the PACC had ever coerced other doctors into not servicing privately owned medical associations. "He said he welcomed competition from these groups but would not want to be on their staffs 'because the doctors did not have some part in framing their policies." 126

*Time* magazine discussed the PACC in a 1961 article about Health Maintenance Organizations (HMOs) and their precursors. <sup>127</sup>

That physicians can do it themselves, with no third party intervening or insurance company overriding, is shown by a bold experiment that has been running for 23 years in Oregon. This is an

<sup>&</sup>lt;sup>121</sup> Ibid, pages 1132-1136.

<sup>&</sup>lt;sup>122</sup> Ibid, 1135. Note that the letters in the transcript of the proceedings are only listed by topic, they are not reproduced in their entirety.

<sup>&</sup>lt;sup>123</sup> "The United States of America, Appellant, vs. Oregon State Medical Society, Oregon Physicians Service, Clackamas County Medical Society, et al.," Transcript of Record [Vol. I], Supreme Court of the United States, October term 1951, 4. <sup>124</sup> Ibid, 6.

<sup>&</sup>lt;sup>125</sup> "State Doctors Get Clean Bill on Monopoly," *The Oregonian*, September 29, 1950, 1.

<sup>&</sup>lt;sup>126</sup> "Oregon City M. D. Denies Coercion in Prepay Cases," *Oregon Journal*, January 25, 1950, 3.

<sup>&</sup>lt;sup>127</sup> Note that the term "HMO" was not used in the article and did not come into usage until the 1970s.

(Expires 5/31/2025)

## McLean, Edward and Anne, House

Name of Property

Clackamas Co., OR

County and State

attempt to combine solo practice (which many A.M.A. members still prefer), fee for service, free choice of physician and full prepayment. Sponsor of the plan is the Physicians' Association of Clackamas County (pop. 113,000), adjoining Portland. Every physician practicing in the county is eligible to join, and all have done so. Every resident is eligible, at \$7.50 a month, to receive whatever medical and surgical services he needs. He chooses his own doctor. When he gets treatment, the doctor sends the bill to the P.A.C.C. If illness has been running at average rates, the doctor gets his full fee, according to a set schedule. If there has been a lot of illness, so that charges outstrip premiums collected, the doctors take a proportionate cut.<sup>128</sup>

Alain Enthoven, a health care consultant to the Carter administration and the Reagan administration, under questioning by (Oregon) Senator Packwood in 1979, said, "[I]t is Physician's Association of Clackamas County. They have an individual practice association and they compete against Kaiser. A lot of people have the choice... These PACC doctors have to sweat blood to get the costs down. They are very tough on each other but they do it in order to serve up a good, efficient package for their enrolled members." 129

The Federal government and its entities, as well as the American Medical Association, slowly came around to supporting the PACC and other similar models. In 1969, the PACC won agreement from the Oregon State Public Welfare Division to initiate a pilot study program in which PACC would administer and underwrite the physician, hospital, and prescription drug portion of the state's Medicaid program for welfare residents in Clackamas County. <sup>130</sup> By the 1970s, the U. S. government began to promote the HMO concept as a means of controlling the spiraling costs of health care as well as meeting the public's demand for better, more accessible health care services. The July 1979 discussions on health care reform in the U. S. Senate acknowledged the earlier "strong and pervasive anti-HMO bias in the policies of the federal government, and the consequent lack of incentives for consumers and providers..." <sup>131</sup>

#### Other Career Achievements of Dr. E. H. McLean

Hutchinson Hospital, at 1104 6<sup>th</sup> Street in Oregon City, has some early association with Dr. McLean. The building was originally a single-family home occupied by Mrs. Ida Hutchinson. <sup>132</sup> By December 1922, it was serving as a maternity hospital, run by Mrs. Hutchinson after Dr. Edward McLean convinced her to do so. <sup>133</sup> By 1942, it was serving as one of Oregon City's two casualty hospitals; the other being the Oregon City Hospital. <sup>134</sup> Sometime between 1925 and 1950, the building was greatly enlarged in two directions, with another addition in 1985. <sup>135</sup> A group of physicians purchased Hutchinson Hospital in 1954, renaming it Doctor's Hospital.

Dr. Edward McLean served as a physician and surgeon to the local community, working out of his own Oregon City clinic by 1937. By 1941, the McLean Clinic at 7<sup>th</sup> and High Street in Oregon City was listed in the directory as the "McLean and Mathews Clinic," including Dr. Thomas J. Mathews, McLean's associate by then.

<sup>&</sup>lt;sup>128</sup> "Medicine: The A.M.A. and the U.S.A.," *Time*, July 7, 1961, accessed at <a href="https://content.time.com/time/subscriber/article/0,33009,872563-3,00.html">https://content.time.com/time/subscriber/article/0,33009,872563-3,00.html</a>

<sup>&</sup>lt;sup>129</sup> Presentation of Major Health Insurance Proposals: Hearings Before the Committee on Finance, United States Senate, June 19 and 21, 1979 (U.S. Government printing office, Washington D.C.: 1979), 248.

<sup>&</sup>lt;sup>130</sup> Berkanovic, et al, *The Milbank Memorial Fund Quarterly, Health and Society*, Spring 1975, 241-243.

<sup>&</sup>lt;sup>131</sup> Alain C. Enthoven, Ph. D., "CONSUMER-CHOICE HEALTH PLAN (second of two parts)" in *Congressional Record—Senate*, July 12, 1979, 18259.

<sup>&</sup>lt;sup>132</sup> Mrs. Hutchinson was noted as hosting a large gathering at her home in an article in the *Oregon City Enterprise*, May 20, 1921, 5.

<sup>&</sup>lt;sup>133</sup> Jane Altier, "Hutchinson Hospital," Oregon Resource Inventory Form, May 1982; also [ad], *The Banner-Courier*, December 7, 1922, 11.

<sup>&</sup>lt;sup>134</sup> Ralf Couch and Dr. V. A. Douglas, "Survey of Emergency Medical Service: Clackamas County & Oregon City." July 19, 1942, 3.

<sup>&</sup>lt;sup>135</sup> The comparison is made by looking at Sanborn Fire maps from 1925 and 1950.

(Expires 5/31/2025)

#### McLean, Edward and Anne, House

Name of Property

Clackamas Co., OR

County and State

In 1942, as the U.S. entered WWII, Edward McLean was 56 years old, and was appointed by Governor Sprague as a member pro tem of the state board of medical examiners, replacing Dr. Frank Fowler who was serving with the army medical corps. <sup>136</sup> McLean's part in World War II was to serve as state director of procurement and assignment of physicians for Selective Service. <sup>137</sup>

Dr. McLean was elected President of the Oregon State Medical Society in 1944. <sup>138</sup> As head of the organization, he brought forth a resolution promoting medical education. The American Medical Society approved it in 1950 and the American Medical Education Association was initiated, providing a national fund for medical students. <sup>139</sup> For ten years, from 1941-1951, McLean also served as the Oregon State Medical Society's delegate to the American Medical Association. <sup>140</sup> He suffered a major heart attack in 1946, and although he mostly recovered, his later career was affected.

#### McLean Residence 1969 to the present

Robert Moses, New York's famous Public Works director, advised the City of Portland and Multnomah County to construct a highway encircling the Portland region in 1943, and by 1965 this ring road, now I-205, was becoming a reality. The route created a new freeway bridge just downstream of an existing two-lane bridge in West Linn, running approximately parallel to the McLean property frontage and dramatically impacting the views from the house and property. Named the George Abernethy bridge, it was opened in May 1970.

The City of West Linn purchased the McLean house and property for \$27,000, using a combination of funding including a donation by the McLean family of 25% of the cost. In the early 1970s, West Linn then developed plans for West Bridge Park that included a two-lane boat ramp, a small restaurant, tennis courts, picnic areas, and parking on the McLean property. These plans ran into neighborhood opposition, however, and the City Council appointed a group to develop an alternate plan for the site in 1979. This group became the Friends of the McLean House, and advocated for keeping and restoring the house and parts of the landscaping on the property. The park was renamed McLean House and Park, and the house has had a successful four decades as a public park and venue, rented for community events, meetings, educational classes, art shows, weddings, receptions, family parties and other community uses. The McLean House has retained a very high level of integrity, which is unusual for residences of this era. In fact, most of the surrounding residences of the 1920 to 1940 era in the adjacent Holly Grove area were found to be altered in a recent survey. 143

## **Comparative Analysis**

This section first describes the buildings plausibly associated with the development of the PACC health care system and establishes the McLean House as the building that can still reflect the PACC's historical significance. The second section compares the McLean House with other properties of a similar architectural style and era.

#### PACC-associated buildings

There were three individual doctors who were part of the 1938 beginning of the PACC; Doctors McLean, Steele, and Cleland. However, only Dr. McLean and Dr. Steele appeared to be actively involved in the correspondence related to the development of the PACC, as discussed in Section 8. Both of these men had

<sup>&</sup>lt;sup>136</sup> "On Medic Board," *Medford Mail Tribune*, September 22, 1942, 1.

<sup>&</sup>lt;sup>137</sup> "Rites Set Thursday for Dr. McLean, 84," *Oregon Journal*, February 24, 1971, 7.

<sup>&</sup>lt;sup>138</sup> "Dr. McLean Named New Medical Head," *Oregon Journal*, September 4, 1944, 13.

<sup>&</sup>lt;sup>139</sup> "Dr. McLean Honored," *Oregon Journal*, July 15, 1956, 17.

<sup>&</sup>lt;sup>140</sup> "Coquille Doctor President-Elect of Medic Group," *Oregon Journal*, October 14, 1951, 4.

<sup>&</sup>lt;sup>141</sup> George Kramer, "The Interstate Highway System in Oregon: A Historic Overview," for the Oregon Department of Transportation, May 2004, 58.

<sup>142</sup> West Linn Historical Society, https://www.westlinnhistory.org/history/mclean-house

<sup>&</sup>lt;sup>143</sup> Fitzgerald, 27-29. 41 properties were surveyed; due to the majority of the residences having been altered, the survey team did not recommend listing on the National Register for the Holly Grove neighborhood, but did recommend a city conservation overlay for the area.

(Expires 5/31/2025)

## McLean, Edward and Anne, House

Name of Property

Clackamas Co., OR

County and State

various residences and medical offices as of 1938 as well as in the years leading up to 1938, when the PACC system would have been in development.

- 1. The Roos Building, at 722-724 Main Street, Oregon City (Figures 19a and 19b) served as Dr. McLean's offices after he left the partnership with Dr. Frank Mount. McLean may have had a solo practice until he was joined by Dr. William O. Steele in 1931. The building has been altered guite a bit. The vertical brick piers and the central band above the ground level appear to be retained, but the cornice itself has been flattened, details lost at the pier heads, and the infill between the piers at both ground and upper levels has been changed. The ground floor bays have been completely closed along the north side. A 2000 survey found that the upper floor facades had been restored; "[i]n the 1920s, a barber shop and soft drinks shop occupied the ground floor and the upper floor provided office space. By the mid-1930s, George Nickles's Buster Brown Shoe Store was located at 724, a spot it continued to occupy for many years." 144 The building was found to be potentially eligible as a contributing resource in a historic district, but the building is far from being individually eligible, even under Criterion A. 145 The restoration in the late 1990s did put windows back in the upper level of the building that appear to be the right size overall and even the right general tripartite patterning, but the modern windows are not similar to the decorative, operational windows that previously existed. Further, while the offices upstairs served both Dr. McLean from approximately 1923 until 1937 and Dr. Steele from approximately 1931 possibly well into the 1950s, surveys in 1980s and in 2000 do not even mention the doctors' presence, and evidence of their association at the building is scanty. While more associative evidence may be found to bolster the Roos Building as one of the places where McLean (and Steele) developed the PACC, the building does not maintain sufficient integrity and may not be recognizable to users of the building in the 1930s.
- 2. *The McLean Clinic*, at 406 7<sup>th</sup> Street (see Figures 17a, 17b, 18a, and 18b), was built at the upper area of Oregon City, separated from the lower area by a bluff. The clinic was designed for Dr. McLean by Tucker & Wallmann Architects of Portland in 1937.<sup>146</sup> In plan it was originally a T shape, with a 1.5-story gabled component near to High Street with distinctive parapet walls on either end, both with paired chimneys.<sup>147</sup> Dr. McLean certainly had an office in the building and by 1937 would have been deeply engaged in the development of the PACC. By 1950, the building was L-shaped, with a leg added to the south.<sup>148</sup> Re-surveyed in 2001 or 2002 and found to still be eligible for the National Register of Historic Places, the building became the Oregon City City Hall in 2009 and is now, unfortunately, mostly unrecognizable. More additions have been constructed, especially at Center Street which has become the building's front entry. All windows have been changed, the original entry stripped of its detail, and multiple dormers were added. The building survives, but lacks sufficient integrity to illustrate its past medical office use or its original Arts and Crafts-style design.
- 3. *Dr. William O. Steele Jr. residence*. Not extant. Dr. Steele had lived in West Linn since 1931, when he was 26 years old. According to his 1982 obituary, he began work at the McLean Clinic that same year. 149 In 1935, Dr. Steele and his family were renting a house on East A St. in West Linn. 150 The 1941 directory did not list a street address, but did still show the family on East A Street. Much of the southern end of East A St. was destroyed in 1969 for I-205, but two blocks of it survive, now called Amy Street. The 1940 census lists the Steele residence on East A after surveying West A residences, which

<sup>&</sup>lt;sup>144</sup> Michelle L. Dennis, "722-724 Main Street," Historic Resource Survey Form, 2000.

<sup>&</sup>lt;sup>145</sup> Note that individually eligible resources nominated under Criterion C, for architecture, are generally held to a somewhat higher standard of integrity than those nominated individually under other National Register Criteria.

<sup>&</sup>lt;sup>146</sup> A note about the construction date of the clinic; multiple secondary sources list the construction date as 1936. This date does not appear to be correct based on the 1937 drawings date or any other evidence.

<sup>&</sup>lt;sup>147</sup> McLean Clinic drawings by Tucker & Wallmann, 1937. Oregon Historical Society, MSS 3044-9.

<sup>&</sup>lt;sup>148</sup> Sanborn Fire Insurance Map #17, Oregon City, 1925-1950.

<sup>&</sup>lt;sup>149</sup> "Dr. W. O. Steele Jr.," [Obituary], *Oregonian*, January 17, 1982, 30. The McLean Clinic on 7<sup>th</sup> Street did not yet exist, but Dr. Steele likely began working with Dr. McLean at his office in the Roos Building on Main Street, Oregon City in 1931. <sup>150</sup> 1940 U. S. census

(Expires 5/31/2025)

#### McLean, Edward and Anne, House

Name of Property

Clackamas Co., OR

County and State

means it was at the southern end of East A where it once intersected with West A. It is therefore presumed demolished, unless it was moved elsewhere.

4. The Edward and Anne McLean House, at 5350 River Street, West Linn, was completed in 1927. The house, where McLean kept a study for his work, is not only the sole remaining resource in West Linn associated with the PACC, but is also the only resource with good (in this case, excellent) integrity of any of the offices McLean used in the period 1932 to 1938. It is probable that many of the details of the Physicians' Association of Clackamas County were worked out in the upstairs study of the McLean House.

#### Architecture

Six resources will be compared to the McLean House; four in West Linn and two in Oregon City. These resources were selected to capture an equal or higher status of eligibility to the National Register of Historic Places (NRHP) as well as to highlight the changes over time in Colonial Revival style and the English Cottage/Tudor style.

In West Linn, the Oregon SHPO database shows three surveyed residential pre-war (constructed before 1942) Colonial-Revival style buildings in West Linn that are designated ES (eligible for the NRHP at an individual level), including the McLean House. None are individually listed. The other two resources in the database are the Bauersfeld House at 20685 Willamette Drive and a house at 5475 Grove. In the National Register-listed Willamette Historic District, further west of the property, the Colonial Revival-style 1747 5th Avenue is contributing to its district. Nearby, the Hermann House, at 5575 River Street, built in 1929, is another example of the English Cottage/Tudor style popularity during the 1920s and 1930s and is also a West Linn Landmark. The McLean House will be compared to these four local resources.

As of 1990, a Clackamas County cultural resource survey group noted that there were only a small number of single-family homes in period revival styles in the 1990 study area. <sup>151</sup> The surveyors counted a total of only four English Cottage style residences, all built between 1926 and 1930, and three Colonial Revival style residences, built between 1920 and 1934. <sup>152</sup> It is somewhat surprising that there are so few examples from the whole of Clackamas County that are individually listed on the NRHP of a residential style that was so prevalent and common during an extended period of time (1880s to 1940s). In Clackamas County, there are only two Colonial Revival-style single-family dwellings listed individually on the NRHP; the John McLoughlin House in Oregon City, which dates from an earlier period, and the Elizabeth Clark House, also in Oregon City and built in 1930. <sup>153</sup> The E. Clark House, plus one additional Colonial Revival style residence in Clackamas County will be added to the architectural comparisons to the McLean House: the John [G.] P. Cleland House in Oregon City, a Clackamas County Historic Landmark found to be ES in previous surveys (eligible for the NRHP at an individual level). <sup>154</sup> While these last two residences are regional rather than local to West Linn, they are both "just across the river" in Oregon City and help to provide a threshold for architectural eligibility to the NRHP.

1. Bauersfeld House, 20685 Willamette Drive, West Linn (Figure 21a). The Bauersfeld House, constructed in 1928, is a local historic landmark in West Linn. A recent survey found it to be individually eligible for the National Register. The house is located on a very busy highway, however, and could not be adequately photographed or evaluated safely by the preparer. The 2-story side-gabled house has multipane double-hung windows with shutters in front, and a Palladian window above the columnar entry. It appears to be a good example of Colonial Revival style. There are some substantial additions

<sup>&</sup>lt;sup>151</sup> Koler/Morrison Planning Consultants, "Clackamas County, Oregon Historic Context Statement," 1990. The study area included most, but not all of Clackamas County; not the Bolton area of West Linn, as shown on p.7.

<sup>&</sup>lt;sup>152</sup> Koler/Morrison Planning Consultants, 32.

<sup>&</sup>lt;sup>153</sup> According to Oregon Historic Sites database as of January 15, 2024.

<sup>&</sup>lt;sup>154</sup> There are 14 Colonial Revival-style single residences that are Clackamas County Historic Landmarks, according to the Oregon Historic Sites Database. Four of these are "ES;" none are in West Linn. The two chosen were constructed in the 1920-1940 period.

#### McLean, Edward and Anne, House

Name of Property

Clackamas Co., OR

County and State

at side and rear, however, so the house may not have sufficient integrity for listing individually on the NRHP for its architecture. 155

- 2. [House], 5475 Grove, West Linn (Figure 21b). The house at 5475 Grove, nearby to the McLean House, is a Dutch Colonial design, with a few alterations visible, such as replaced siding at the upper level and a one-story bump-out addition at the side. The house is listed in the Clackamas County assessor website as constructed in 1925. It is a fine example of 1920s Dutch Colonial style, but its integrity might prevent the house from individual listing for its architecture alone.
- 3. *[House]*, 1747 5<sup>th</sup> Avenue, West Linn (Figure 22a). This 1905 house in the Willamette District is one of only three examples of Colonial Revival style in the National Register-listed district and the only one that is listed as contributing to the Willamette historic district. <sup>156</sup> The district as a whole represents an earlier period and the house illustrates a small, vernacular example of the Colonial Revival style. Its tall, narrow windows clearly relate to the Victorian era rather than the Colonial style. The house is more "vernacular" than "Colonial" so not representative of a similar style or time period as the McLean House.
- 4. Herrman House, 5575 River Street, West Linn (Figure 22b). The 1929 Herrman House is an English Cottage or Tudor Revival style residence, perhaps more Tudor with the very steep cross gable feature at the front. Like the McLean House, it features multipane windows, lush plantings, and magnificent trees. It is situated on a much smaller lot than the McLean House, between other houses on River Street, so it is a house facing a street rather than a house that volumetrically occupies its property like the McLean House. 5575 River St. was not assessed for integrity as it is difficult to see from the right-of-way, but is quite different stylistically, without the symmetry, formality, and classical underpinnings of the Colonial Revival style.
- 5. *Elizabeth Clark House*, 812 John Adams St, Oregon City (Figure 20b). Designed by Morris H. Whitehouse, the E. Clark House was completed in 1930 and listed on the National Register in 1990 under Criterion C (for architecture). The house combines "a popular period revival style with the stripped classicism that would characterize [Whitehouse's] later work. The house is also significant as a rare and excellent example of the Georgian style in Oregon City." The E. Clark House, designed in the same period as the McLean House, is architect-designed. Yet, like the McLean House, the E. Clark house is not a "textbook" example of Colonial Revival (or, certainly, the Georgian subset of that style); in fact it is a rather unique, and slightly severe, design for its time.
- 6. John [G.] P. Cleland House, 14343 Clackamas River Road, Oregon City (Figure 20a). Dr. John "Jack" G. P. Cleland was an associate of Dr. McLean and helped to develop Clackamas County's health insurance program, the Physicians' Association of Clackamas County. Cleland moved to Oregon City in 1927 after teaching for eight years at McGill University in Canada. Doctor Cleland was an accomplished surgeon and obstetrician who first resided (at least in 1930) at a rented house in Oregon City. 158 A Toronto architect and relative of the Clelands, J. Irving Lawson, designed the high-style Colonial Revival style house on Clackamas River Road for Cleland's family in 1936. 159 The house is considered a handsome example of the style, including such details as quoining, a formal entry with curved pediment and plain side pilasters, and an elliptically arched false arcade at the garage front. 160

<sup>&</sup>lt;sup>155</sup> Information from a realty website, <a href="https://www.compass.com/listing/20685-willamette-drive-west-linn-or-97068/1395728973659976449/">https://www.compass.com/listing/20685-willamette-drive-west-linn-or-97068/1395728973659976449/</a> dated 2023.

<sup>&</sup>lt;sup>156</sup> West Linn Historic Resources Advisory Board, and City of West Linn and Oregon SHPO staff, "Willamette Historic District," NRIS #09000768, 2013, 6.

<sup>&</sup>lt;sup>157</sup> Jane Morrison, "Clark, Elizabeth, House," 1990, 8:4.

<sup>&</sup>lt;sup>158</sup> U.S. Census, 1930. The address might be 1133 but the street name is illegible.

<sup>159</sup> Hawkins and Willingham, 264-265.

<sup>160</sup> Ibid

(Expires 5/31/2025)

## McLean, Edward and Anne, House

Name of Property

Clackamas Co., OR

County and State

While it is almost a decade younger than the McLean House, its features are more universally obvious as a Colonial Revival design. The Cleland House, if it retains integrity, deserves to be listed on the National Register as an excellent example of "high" Colonial Revival style.

7. Edward and Anne McLean House, at 5350 River Street, West Linn, was completed in 1927. Also a local historic landmark in West Linn, the house is the only surveyed single-dwelling resource in the Colonial Revival, English Cottage, or Tudor Revival styles to be evaluated as individually significant (ES) in West Linn, except for the Bauersfeld House. 161 While the Bauersfeld House may be individually eligible as well, (its integrity was not assessed), the McLean House is a finely constructed and remarkably intact example of Colonial Revival style of the mid-to-late 1920s, with an excellent response to its well-planted site through its secondary stylistic influence; the English Cottage style. The symmetry and formality of the Colonial Revival style create a visible and identifiable presence as the house faces the river. It is highly representative of the typical early eclecticism of Colonial Revival styles combined with other influences, as opposed to the later, more historically "accurate" trends in Colonial Revival architecture. For this reason the house rises to the level of the individually listed Elizabeth Clark House in Oregon City, a resource also of about the same age and demonstrating a somewhat eclectic example of Colonial Revival style. Locally, in West Linn, the McLean House provides a distinguished example of stylistic trends of its time, a designed relationship between the house and its site, and excellent integrity; making it highly eligible under Criterion C.

#### Conclusion

The Edward and Anne McLean House retains a very high association with Dr. McLean, a well-regarded local doctor. The house not only is a treasure of original materials, handiwork, and especially design illustrating the most popular residential trends of the late 1920s in West Linn and Oregon City, but it also can be tied to an important development in health and medicine in West Linn and Oregon City: the development (1932-1938) of the first organization formed to improve health care delivery for local doctors and local millworkers, the Physicians Association of Clackamas County. The McLean house is not the only specific location tied to the development of the PACC, but the house represents Dr. McLean's only personal office in West Linn and the only resource of any of his offices to retain integrity. As visible in the comparative images (Figures 18a and 18b; 19a and 19b) for the locations in Oregon City where Dr. McLean had professional offices, the other buildings no longer retain sufficient integrity to illustrate their original period of construction or their use during that 1932-1938 Depression-era period.

<sup>&</sup>lt;sup>161</sup> Oregon Historic Sites Database as of February 15, 2024.

## McLean, Edward and Anne, House

Name of Property

Clackamas Co., OR

County and State

## 9. Major Bibliographical References

**Bibliography** (Cite the books, articles, and other sources used in preparing this form.)

- --, Presentation of Major Health Insurance Proposals: Hearings Before the Committee on Finance, United States Senate, June 19 and 21, 1979. Washington D.C.: U.S. Government printing office, 1979.
- --, Congressional Record—Senate, July 12, 1979. Accessed at <a href="https://www.govinfo.gov/content/pkg/GPO-CRECB-1979-pt14/pdf/GPO-CRECB-1979-pt14-5-1.pdf">https://www.govinfo.gov/content/pkg/GPO-CRECB-1979-pt14-5-1.pdf</a> [discussion of Durenberger-Boren bill and introduced articles and background information] Pp. 18231- 18262.
- American Association of Foundations for Medical Care (AAFMC) for the U. S. Department of Health and Human Services, "Physicians Association of Clackamas County: A Case Study of an IPA in Gladstone, Oregon". Rockville, Maryland: U.S. Department of Health & Human Services, 1980.
- Beckham, Stephen Dow, "The Willamette Falls Fishery: Tribal Use and Occupancy, Treaties, Reserved Rights, Adjudicated Claims, and Tribal Fishing in the Modern Era," Confederated Tribes of the Grand Ronde Community, 2018, accessed at <a href="https://weblink.grandronde.org/WebLink/Browse.aspx?id=95476&dbid=0&repo=Grand-Ronde">https://weblink.grandronde.org/WebLink/Browse.aspx?id=95476&dbid=0&repo=Grand-Ronde</a>.
- Bergquist, Timothy, PhD. "Hugh Daniel Burns (1807-1870)," entry for the *Oregon Encyclopedia*, updated April 29, 2020. Portland State University and the Oregon Historical Society, accessed at <a href="https://www.oregonencyclopedia.org/articles/burns-hugh-daniel/#.X-vlqBalY2x">https://www.oregonencyclopedia.org/articles/burns-hugh-daniel/#.X-vlqBalY2x</a>.
- Berkanovic, Emil, Leo G. Reeder, Alfred C. Marcus, and Susan Schwarz, "The Effects of Prepayment on Access to Medical Care: The PACC Experience," *The Milbank Memorial Fund Quarterly, Health and Society*, Spring, 1975, Vol. 53, No. 2 (Spring, 1975), pp. 241-254.
- Bolton Neighborhood Association, "Historic Bolton Neighborhood Walking Tour," 2008.
- Connolly, Tom, "Cultural Resources Planning Document for the Oregon City-West Linn Pedestrian & Bridge Concept Plan (Redacted Version)," May 12, 2021.
- Couch, Ralf, and Dr. V. A. Douglas, "Survey of Emergency Medical Service: Clackamas County & Oregon City." July 19, 1942. Accessed at <a href="https://sos.oregon.gov/archives/exhibits/ww2/Documents/protect-med1.pdf">https://sos.oregon.gov/archives/exhibits/ww2/Documents/protect-med1.pdf</a>
- Drake, Bruce Holmes, and Eileen Drake, *West Coast Woods Model Home*, National Register of Historic Places Nomination Form. National Park Service, 2002.
- Fitzgerald, Kimberli, and Amy McFeeters-Krone, "City of West Linn Historic Context Statement, Willamette and Holly Grove Neighborhoods." 2006, available on the Oregon Historic Sites Database.
- Gates, Heather. "West Linn: (A Liquid Heritage)," May 1991. Thesis, unknown school or program, accessed at the West Linn public library.
- Gratreak, Leesa/ HDR, Inc., "McLean House," Section 106 Documentation Form for ODOT work including Abernethy Bridge seismic retrofit/widening, recorded August 15, 2017, on file at Oregon SHPO.
- The Harvard Law Review Association, "The Role of Prepaid Group Practice in Relieving the Medical Care Crisis," *Harvard Law Review*, February 1971, Vol. 84, No. 4, pp. 887-1001.

McLean, Edward and Anne, House	Clackamas Co., OR
Name of Property	County and State

- Hawkins, William J. III and William F. Willingham, *Classic Houses of Portland, Oregon, 1850-1950*. Portland, OR: Timber Press, 1999.
- Lewis, David, "Willamette Valley Treaties," entry for the *Oregon Encyclopedia*, updated January 2021. Oregon Historical Society, accessed at <a href="https://www.oregonencyclopedia.org/articles/willamette">https://www.oregonencyclopedia.org/articles/willamette</a> valley treaties/#.YNZLe0xlA2x.
- Koler/Morrison Planning Consultants, "Clackamas County, Oregon Historic Context Statement," August 1990.
- Marks, Clifford, "Inside the American Medical Association's fight over single-payer health care," *The New Yorker*, February 22, 2022. Accessed online at <a href="https://www.newyorker.com/science/annals-of-medicine/the-fight-within-the-american-medical-association">https://www.newyorker.com/science/annals-of-medicine/the-fight-within-the-american-medical-association</a> on February 8, 2024.
- Matthews, Laurie, et al. *Willamette Falls Legacy Project Cultural Landscape Report.* Public draft, October 2017. accessed online January 9, 2024 at <a href="https://www.willamettefallslegacy.org/the-cultural-landscape-at-willamette-falls/">https://www.willamettefallslegacy.org/the-cultural-landscape-at-willamette-falls/</a>.
- Nelson, Judy, "McLean House History- just a start," email to Roger Shepherd, May 23, 2002. [Author noted that the information is based on an interview with Edward N. McLean, son of Edward H. and Anne McLean; no notes, dates, or recordings of the interview were found in the papers of the Friends of the McLean House].
- "The United States of America, Appellant, vs. Oregon State Medical Society, Oregon Physicians Service, Clackamas County Medical Society, et al.," Transcript of Record [Vol. II], Supreme Court of the United States, October term 1951.
- Watters, Mike, "The History of McLean Park and House," pamphlet printed by Friends of McLean Park and House, 2022.
- Welch, William D. A Brief History of Oregon City and West Linn Oregon: Highlights in the Development of an Historic Community Whose Pioneers Fashioned and Rocked the Cradle of a Great State. [West Linn?] Oregon: Crown Zellerbach Corporation, June 1941.
- West Linn Bicentennial Committee (Geldaker, Carol and Marionbeth Wolfenden, co-chairs), "Just Yesterday: A Brief Story of West Linn, Oregon." City of West Linn, Oregon, 1976.

	•	•	,	, ,	,	
(Newspapers):		Ве	nner-Courier ( eaverton Enterp egonian, varion	prise,		
		01	cycinaii, vano	us uaics		

The Oregon Journal, various dates

Roseburg News-Review,

Historic Resources Survey Number (if assigned): N/A

West Linn Tidings, various dates

west Limi Tidings, various dates				
Previous documentation on file (NPS): preliminary determination of individual listing (36 CFR 67 has been requested) previously listed in the National Register previously determined eligible by the National Register	Primary location of additional data: State Historic Preservation OfficeOther State agencyFederal agency Local government			
designated a National Historic Landmark recorded by Historic American Buildings Survey # recorded by Historic American Engineering Record #	University Other Name of repository:			
recorded by Historic American Landscape Survey #				

McLean, Edward and Anne, House  Name of Property			Clackamas Co., OR County and State		
10. Geographical	Data				
Acreage of Prope (Do not include previou	rty 2.47 sly listed resource acreage; enter "Less the	nan one" if the acreage is .99 or less)			
Latitude/Longitud Datum if other than (enter coordinates to 6	n WGS84:				
1 45.364310°	-122.607246°	3			
Latitude	Longitude	Latitude	Longitude		
2		4			
Latitude	Longitude	Latitude	Longitude		
The nominated a acres and .54 acr		pers 22E30DB01300 and 22	2E30DB01200, respectively 1.93 given Clackamas County parcel		
Boundary Justific	cation (Explain why the boundaries were	e selected.)			
family for over 40 in 1969 as well a	years, excepting the ODOT ri	ght-of-way beneath the I-40 ne site at its south corner, w	family in 1922 and retained by the 05 bridge, removed from the propert which was originally part of another		

y residential property. The smaller of the two parcels (tax lot 22E30DB01200) does not reflect the garden aesthetic surrounding the house, but it may have always had a more forested appearance since the McLean house was built (see Figure 15, 1936 photo). It represents the only remaining river frontage of the property.

11. Form Prepared By					
name/title	Kristen Minor	date _July 29, 2024			
organization	Minor Planning & Design for the City of West Linn	telephone 503-706-9618			
street & numb	er 2146 NE 17 <sup>th</sup> Ave	email kristen.minor.pdx@gmail.com			
city or town _	Portland	state OR zip code 97212			

## **Additional Documentation**

Submit the following items with the completed form:

- **Regional Location Map**
- **Local Location Map**
- **Tax Lot Map**
- Site Plan
- Floor Plans (As Applicable)
- Photo Location Map (Include for historic districts and properties having large acreage or numerous resources. Key all photographs to this map and insert immediately after the photo log and before the list of figures).

<sup>&</sup>lt;sup>162</sup> This information was accessed on July 20, 2024, from the "cmap" database of Clackamas County, https://maps.clackamas.us/maps/cmap.

#### McLean, Edward and Anne, House

Name of Property

Clackamas Co., OR

County and State

## Photographs:

Submit clear and descriptive photographs. The size of each image must be 3000x2000 pixels, at 300 ppi (pixels per inch) or larger. Key all photographs to the sketch map. Each photograph must be numbered and that number must correspond to the photograph number on the photo log. For simplicity, the name of the photographer, photo date, etc. may be listed once on the photograph log and doesn't need to be labeled on every photograph.

Photo Log

Name of Property: McLean, Edward and Anne, House

City or Vicinity: West Linn

County: Clackamas State: OR

Photographer: Kristen Minor

Date Photographed: September 21, 2023, unless otherwise noted

Description of Photograph(s) and number, include description of view indicating direction of camera:

Photo 1 of 15: OR ClackamasCounty McLeanHouse 0001

Looking northwest at the front ('east') of the house.

Photo 2 of 15: OR ClackamasCounty McLeanHouse 0002 (date photographed: January 24, 2024)

Looking west at the garage wing and entry driveway.

Photo 3 of 15: OR ClackamasCounty McLeanHouse 0003 (date photographed: January 24, 2024)

Looking south at garage and kitchen doors.

Photo 4 of 15: OR ClackamasCounty McLeanHouse 0004

Looking southeast at rear façade.

Photo 5 of 15: OR ClackamasCounty McLeanHouse 0005 (date photographed: January 24, 2024)

Looking east at 'west' and 'south' walls of house and large trees nearby.

Photo 6 of 15: OR ClackamasCounty McLeanHouse 0006 (date photographed: January 24, 2024)

From River St. looking southwest at house, shed, and parking exit driveway.

Photo 7 of 15: OR ClackamasCounty McLeanHouse 0007

Interior, looking northwest from vestibule towards stair and back of house.

Photo 8 of 15: OR ClackamasCounty McLeanHouse 0008

Interior, in dining room looking northeast.

Photo 9 of 15: OR ClackamasCounty McLeanHouse 0009

Interior, in kitchen looking east/southeast.

Photo 10 of 15: OR ClackamasCounty McLeanHouse 0010

Interior, in living room looking southwest at the fireplace mantel.

Photo 11 of 15: OR ClackamasCounty McLeanHouse 0011

Interior, in Bedroom #1 looking north.

Photo 12 of 15: OR ClackamasCounty McLeanHouse 0012

Interior, in Bedroom #2 looking north.

(Expires 5/31/2025)

## McLean, Edward and Anne, House

Name of Property

Clackamas Co., OR

County and State

Photo 13 of 15: OR\_ClackamasCounty\_McLeanHouse\_0013

Interior, in study looking west.

Photo 14 of 15: OR ClackamasCounty McLeanHouse 0014

Interior, in apartment looking west.

Photo 15 of 15: OR\_ClackamasCounty\_McLeanHouse\_0015

Interior, at top of attic stair looking southeast.

**Paperwork Reduction Act Statement:** This information is being collected for applications to the National Register of Historic Places to nominate properties for listing or determine eligibility for listing, to list properties, and to amend existing listings. Response to this request is required to obtain a benefit in accordance with the National Historic Preservation Act, as amended (16 U.S.C.460 et seq.).

**Estimated Burden Statement**: Public reporting burden for this form is estimated to average 100 hours per response including time for reviewing instructions, gathering and maintaining data, and completing and reviewing the form. Direct comments regarding this burden estimate or any aspect of this form to the Office of Planning and Performance Management. U.S. Dept. of the Interior, 1849 C. Street, NW, Washington, DC.

NPS Form 10-900-a (Rev. 8/2002) OMB No. 1024-0018

## United States Department of the Interior

National Park Service

## **National Register of Historic Places Continuation Sheet**

McLean, Edward and Anne, House
Name of Property
Clackamas Co,, OR
County and State
N/A
Name of multiple listing (if applicable)

Section number Additional Documentation Page 34

**List of Figures** 

(Resize, compact, and paste images of maps and historic documents in this section. Place captions, with figure numbers above each image. Orient maps so that north is at the top of the page, all document should be inserted with the top toward the top of the page.

**Figure 1:** Regional location map. Google Earth application, 2022 imagery.

Figure 2: Local location map. CMap (online platform of Clackamas County), 2024.

Figure 3: Tax lot map.

Figure 4: Site Plan.

Figure 5: Main level plan drawing of Dr. and Mrs. E. H. McLean House by Henderson-Bankus Company,

Inc. No date, circa 1926.

Figure 6: Second level plan, Henderson-Bankus Co.

Figure 7: Basement floor plan, Henderson-Bankus Co.

Figure 8: Primary (east) elevation drawing, Henderson-Bankus Co.

Figure 9: Rear (west), South, and North elevation drawings of E. H. McLean House by Henderson-Bankus

Co.

Figure 10: 1943 image, "Mike," with west corner of house; collection of Friends of McLean House

Figures 11a and 11b: undated images, (a) Dr. and Mrs. McLean and (b) Dr. McLean in his office at the

McLean Clinic. (Collection of Friends of McLean House, provided by Edward N. and

June McLean).

Figure 12: 1980 image, Oregon Journal (collection of Oregon Historical Society)

Figure 13: 1984 survey image, by Pinger/ Altier.

Figure 14: 1922 (partial) Moody Investment Corp. plat of "Unit D," West Oregon City.

Figure 15: 1936 aerial photograph, University of Oregon collection. Overlaid is current property (red dashed

lines) and 1922 plat lines of property (solid yellow line) purchased by the McLeans.

Figure 16: West Bridge Park property proposal, Robert E. Meyer Consultants, 1976.

Figures 17a and 17b: [Comparisons] Northeast and northwest facades of McLean Clinic by Tucker &

Wallmann Architects, March 20, 1937. Oregon Historical Society collection, MSS

3044-9.

Figures 18a and 18b: [Comparisons] Circa 1940 photo of clinic, collection of Friends of McLean House, and

January 25, 2024 photo of McLean Clinic, now Oregon City City Hall. Looking south.

Figures 19a and 19b: [Comparisons] 1914 and 2009 images of the Club/ Roos Building, 722 Main St.,

Oregon City.

NPS Form 10-900-a (Rev. 8/2002) OMB No. 1024-0018

**United States Department of the Interior** National Park Service

## **National Register of Historic Places Continuation Sheet**

McLean, Edward and Anne, House
Name of Property
Clackamas Co,, OR
County and State
N/A
Name of multiple listing (if applicable)

Section number	Additional Documentation	Page	35	

Figures 20a and 20b: [Comparisons] John [G.] P. Cleland House, 14343 S. Clackamas River Rd., and

Elizabeth Clark House, 812 John Adams St., both in Oregon City.

Figures 21a and 21b: [Comparisons]- Bauersfeld House, and 5475 Grove, both in West Linn.

Figures 22a and 22b: [Comparisons]- 1747 5<sup>th</sup> and Herrman Residence, 5575 River St., both in West Linn.

NPS Form 10-900-a (Rev. 8/2002) OMB No. 1024-0018

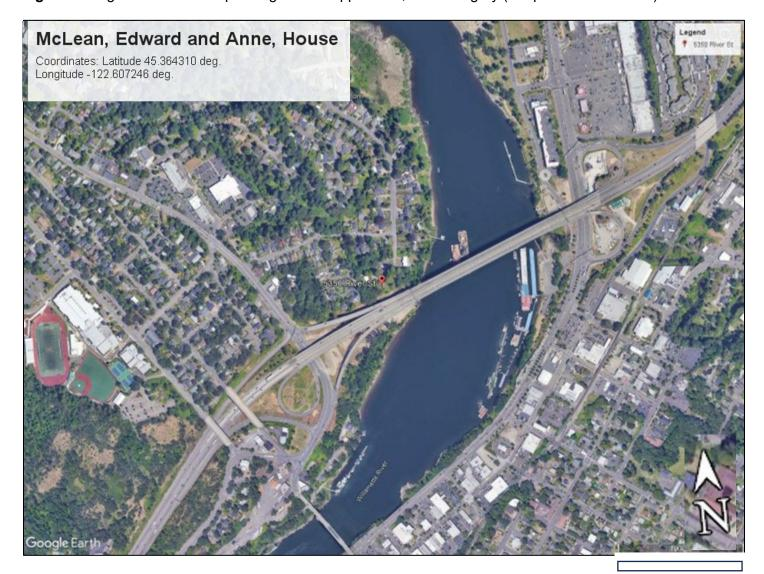
**United States Department of the Interior** National Park Service

# **National Register of Historic Places Continuation Sheet**

Section number	Additional Documentation	Page	36	

McLean, Edward and Anne, House	
Name of Property	
Clackamas Co,, OR	
County and State	
N/A	
Name of multiple listing (if applicable)	

Figure 1: Regional location map. Google Earth application, 2022 imagery (red pin shows location).



Scale 1000 feet

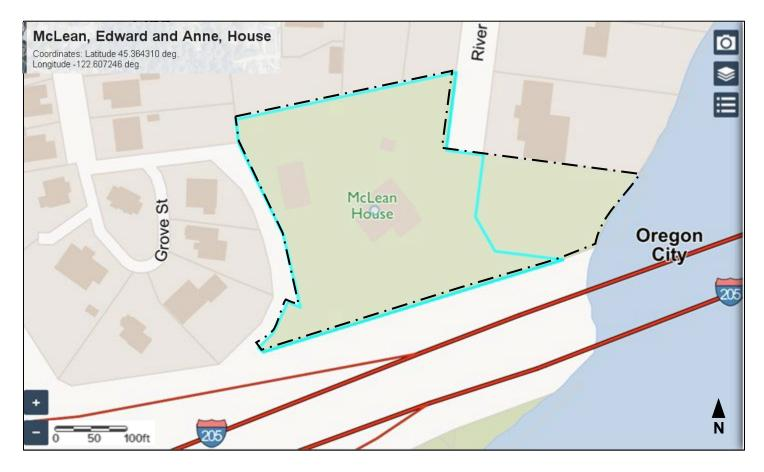
#### **United States Department of the Interior** National Park Service

### **National Register of Historic Places Continuation Sheet**

McLean, Edward and Anne, House
Name of Property
Clackamas Co,, OR
County and State
N/A
Name of multiple listing (if applicable)

Section number Additional Documentation Page 37

**Figure 2:** Local location map. From Clackamas Maps, <a href="https://maps.clackamas.us/maps/cmap">https://maps.clackamas.us/maps/cmap</a>, 2024. The nominated site is shown in black dashed line.

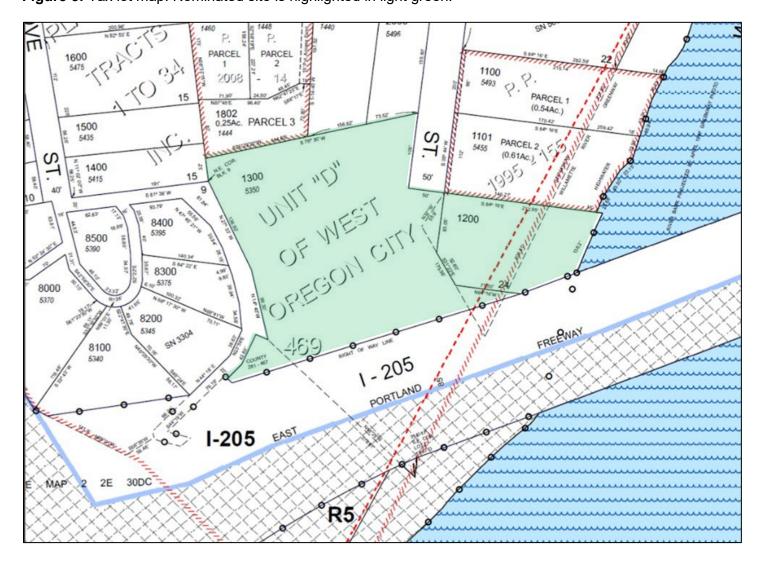


#### **United States Department of the Interior** National Park Service

Section number	Additional Documentation	Page	38	

McLean, Edward and Anne, House
Name of Property
Clackamas Co,, OR
County and State
N/A
Name of multiple listing (if applicable)

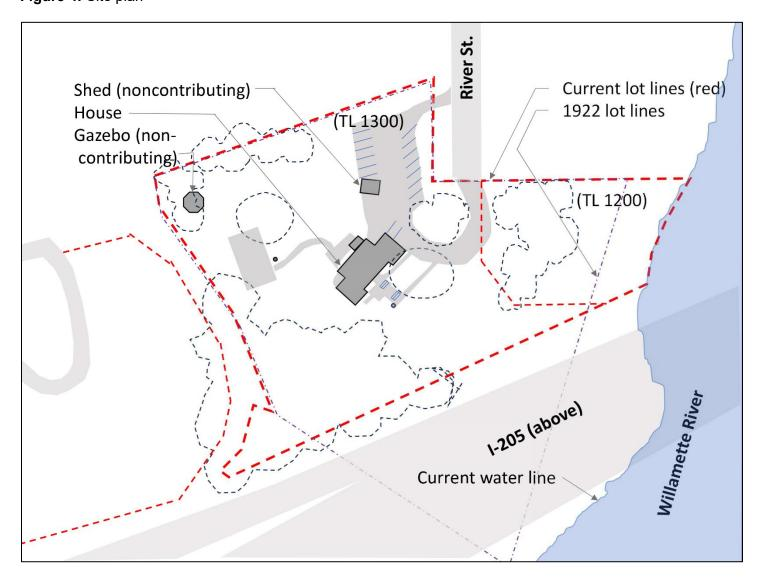
Figure 3: Tax lot map. Nominated site is highlighted in light green.



Section number	Additional Documentation	Page	39	

McLean, Edward and Anne, House
Name of Property
Clackamas Co,, OR
County and State
N/A
Name of multiple listing (if applicable)

Figure 4: Site plan

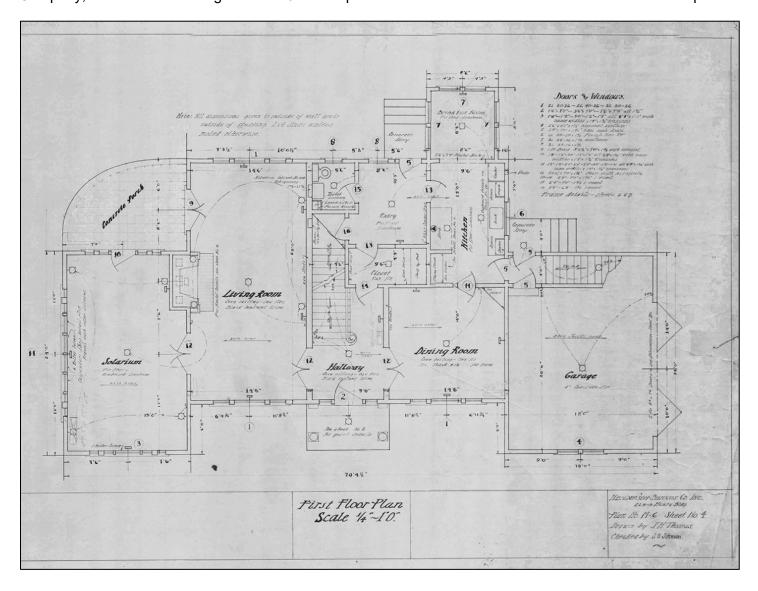


**United States Department of the Interior** National Park Service

Section number	Additional Documentation	Page	40

McLean, Edward and Anne, House
Name of Property
Clackamas Co,, OR
County and State
N/A
Name of multiple listing (if applicable)

**Figure 5:** Main level plan drawing, c.1927, of Dr. and Mrs. E. H. McLean House by Henderson-Bankus Company, Inc. Plan is unchanged as of 2024 except for extension of breakfast room roof over back stoop.



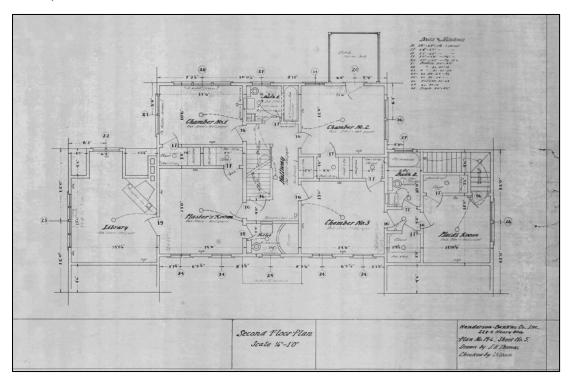
### **National Register of Historic Places Continuation Sheet**

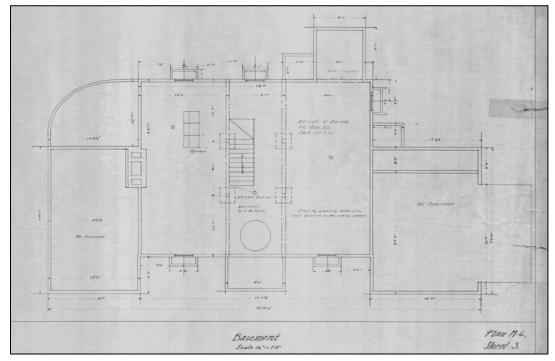
Name of Property
Clackamas Co,, OR
County and State
N/A
Name of multiple listing (if applicable)

McLean, Edward and Anne, House

Section number	Additional Documentation	Page	41	
	, taattoriai Boodinontation	9 -		

**Figures 6 and 7:** Second level plan (above) and basement level plan (below) of Dr. and Mrs. E. H. McLean House by Henderson-Bankus Co., Inc. Plans are unchanged as of 2024 except for extension of breakfast room roof over back stoop.



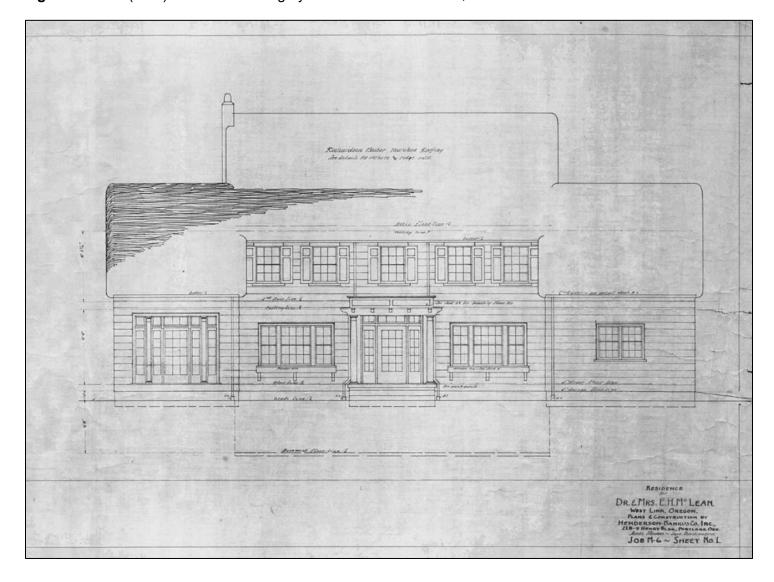


### **United States Department of the Interior** National Park Service

Section number	Additional Documentation	Page	42	

McLean, Edward and Anne, House
Name of Property
Clackamas Co,, OR
County and State
N/A
Name of multiple listing (if applicable)

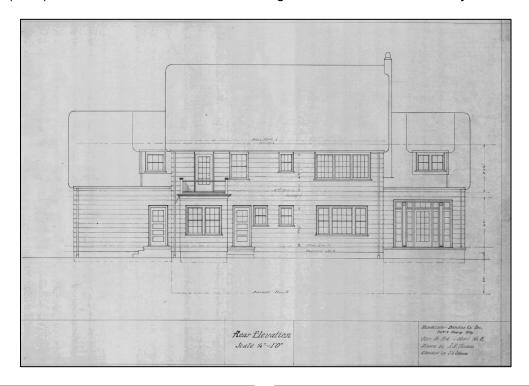
Figure 8: Front (East) elevation drawing by Henderson-Bankus Co., n.d.

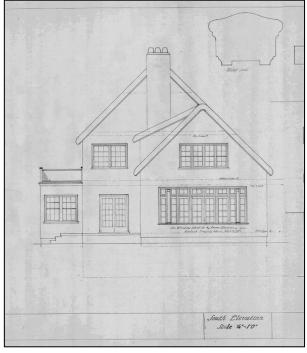


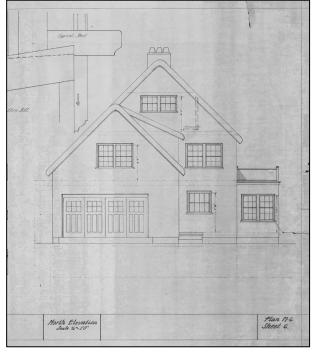
Section number	Additional Documentation	Page	43
		<del></del>	

McLean, Edward and Anne, House
Name of Property
Clackamas Co,, OR
County and State
N/A
Name of multiple listing (if applicable)

Figure 9: Rear (west), South, and North elevation drawings of E. H. McLean House by Henderson-Bankus Co.







#### **United States Department of the Interior** National Park Service

Section number	Additional Documentation	Page	44

McLean, Edward and Anne, House
Name of Property
Clackamas Co,, OR
County and State
N/A
Name of multiple listing (if applicable)

Figure 10: 1943 image, "Mike," with west corner of house; collection of Friends of McLean House.



**Figures 11a and 11b:** undated images, (a) Dr. and Mrs. McLean and (b) Dr. McLean in his office at the McLean Clinic. (Collection of Friends of McLean House, provided by Edward N. and June McLean).






**United States Department of the Interior** National Park Service

Section number	Additional Documentation	Page	45	

McLean, Edward and Anne, House
Name of Property
Clackamas Co,, OR
County and State
N/A
Name of multiple listing (if applicable)

Figure 12: 1980 image, Oregon Journal (collection of Oregon Historical Society).




### **United States Department of the Interior** National Park Service

Section number	Additional Documentation	Page	46	
Socion nambor	Additional Documentation	, ago	70	

McLean, Edward and Anne, House	<b>:</b>
Name of Property	
Clackamas Co,, OR	
County and State	
N/A	
Name of multiple listing (if applicable)	

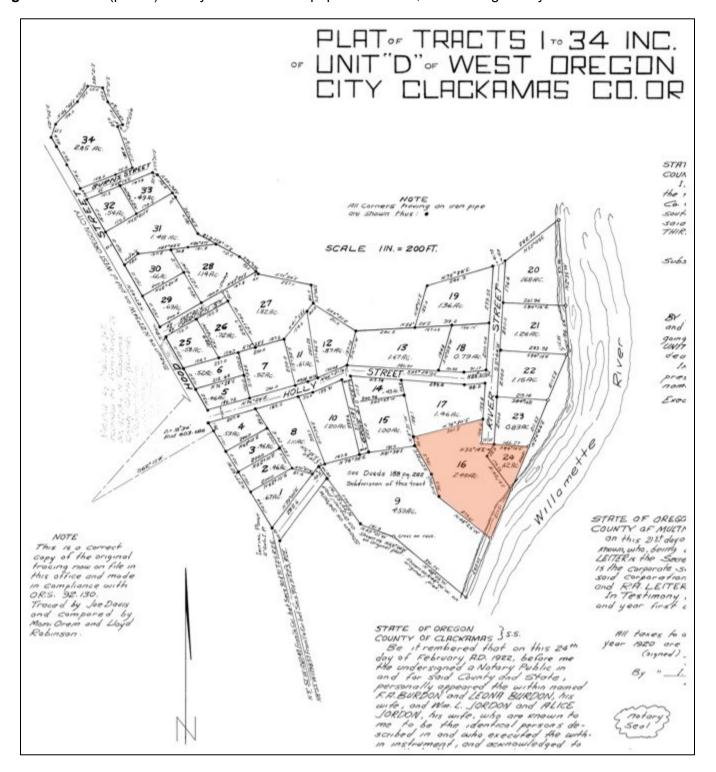
**Figure 13:** 1984 architectural survey image, "McLean Residence," Cultural Resource Survey Form by Pinger/ Altier team.



Section number	Additional Documentation	Page	47	

Lean, Edward and Anne, House	
ne of Property	
ackamas Co,, OR	
inty and State	
A	
ne of multiple listing (if applicable)	

Figure 14: 1922 (partial) Moody Investment Corp. plat of "Unit D," West Oregon City. McLean tracts colored.



## **National Register of Historic Places Continuation Sheet**

McLean, Edward and Anne, House
Name of Property
Clackamas Co,, OR
County and State
N/A
Name of multiple listing (if applicable)

Section number Additional Documentation Page 48

**Figure 15:** 1936 aerial photograph, University of Oregon collection. Overlaid is current property (red dashed lines) and 1922 plat lines of property (solid yellow line) purchased by the McLeans.

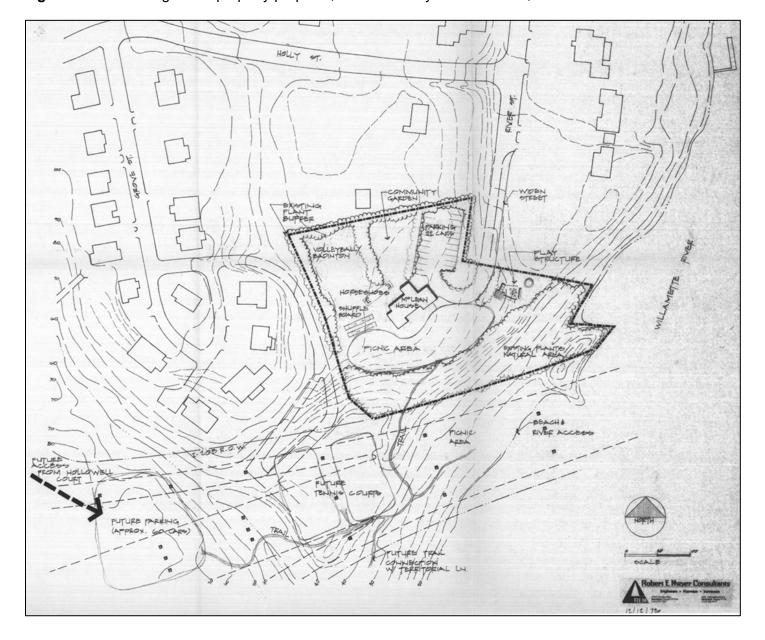


### **United States Department of the Interior** National Park Service

Section number	Additional Documentation	Page	49	

McLean, Edward and Anne, House
Name of Property
Clackamas Co,, OR
County and State
N/A
Name of multiple listing (if applicable)

Figure 16: West Bridge Park property proposal, Robert E. Meyer Consultants, 1976.



**United States Department of the Interior** National Park Service

### **National Register of Historic Places Continuation Sheet**

Section number	Additional Documentation	Page	50

McLean, Edward and Anne, House	
Name of Property	
Clackamas Co,, OR	
County and State	
N/A	
Name of multiple listing (if applicable)	

**Figures 17a and 17b:** [Comparisons] Northeast and northwest facades of McLean Clinic (406 7<sup>th</sup> St.) by Tucker & Wallmann Architects, March 20, 1937. Oregon Historical Society collection, MSS 3044-9.





**Figures 18a and 18b:** [Comparisons] 1940 photo of McLean Clinic, collection of Friends of the McLean House; and January 25, 2024 photo of McLean Clinic, now Oregon City City Hall. Looking south.






**United States Department of the Interior** National Park Service

### **National Register of Historic Places Continuation Sheet**

Section number	Additional Documentation	Page	51

McLean, Edward and Anne, House	
Name of Property	
Clackamas Co,, OR	
County and State	
N/A	
Name of multiple listing (if applicable)	

**Figures 19a and 19b:** [Comparisons]- 1914 and 2009 images of the Club/ Roos Building, 722 Main St., Oregon City [1914: *Chamber of Commerce, Mt. Hood Road Trip*, Clackamas County historical society, image #2014.002.018.001. 2009: Oregon City RLS image].





**Figures 20a and 20b:** [Comparisons]- Cleland House, 14343 S. Clackamas River Rd., and Elizabeth Clark House, 812 John Adams St., both in Oregon City [Cleland Residence photo from Cultural Resource Survey form photo, October 1984, by Altier/ Hayden].





**United States Department of the Interior** National Park Service

### **National Register of Historic Places Continuation Sheet**

Section number	Additional Documentation	Page	52

McLean, Edward and Anne, House	
Name of Property	
Clackamas Co,, OR	
County and State	
N/A	
Name of multiple listing (if applicable)	

**Figures 21a and 21b:** [Comparisons]- Bauersfeld House, 20685 Willamette Drive, and house at 5475 Grove, both in West Linn.





**Figures 22a and 22b:** [Comparisons]- 1747 5<sup>th</sup> and Herrman Residence, 5575 River St., both in West Linn [Herrman Residence image, Cultural Resource Survey form photo, January 1984, by Hayden/ Altier].







Photo 1 of 15: OR\_ClackamasCounty\_McLeanHouse\_0001 Looking northwest at the front ('east') of the house.



Photo 2 of 15: OR\_ClackamasCounty\_McLeanHouse\_0002 Looking west at the garage wing and entry driveway.



Photo 3 of 15: OR\_ClackamasCounty\_McLeanHouse\_0003 Looking south at garage and kitchen doors.



Photo 4 of 15: OR\_ClackamasCounty\_McLeanHouse\_0004 Looking southeast at rear façade.



Photo 5 of 15: OR\_ClackamasCounty\_McLeanHouse\_0005 Looking east at 'west' and 'south' walls of house and large trees nearby.



Photo 6 of 15: OR\_ClackamasCounty\_McLeanHouse\_0006 From River St. looking southwest at house, shed, and parking exit driveway.



Photo 7 of 15: OR\_ClackamasCounty\_McLeanHouse\_0007 Interior, looking northwest from vestibule towards stair and back of house.



Photo 8 of 15: OR\_ClackamasCounty\_McLeanHouse\_0008 Interior, in dining room looking northeast.



Photo 9 of 15: OR\_ClackamasCounty\_McLeanHouse\_0009 Interior, in kitchen looking east/southeast.



Photo 10 of 15: OR\_ClackamasCounty\_McLeanHouse\_0010 Interior, in living room looking southwest at the fireplace mantel.



Photo 11 of 15: OR\_ClackamasCounty\_McLeanHouse\_0011 Interior, in Bedroom #1 looking north.



Photo 12 of 15: OR\_ClackamasCounty\_McLeanHouse\_0012 Interior, in Bedroom #2 looking north.




Photo 13 of 15: OR\_ClackamasCounty\_McLeanHouse\_0013 Interior, in study looking west.



Photo 14 of 15: OR\_ClackamasCounty\_McLeanHouse\_0014 Interior, in apartment looking west.




Photo 15 of 15: OR\_ClackamasCounty\_McLeanHouse\_0015 Interior, at top of attic stair looking southeast.